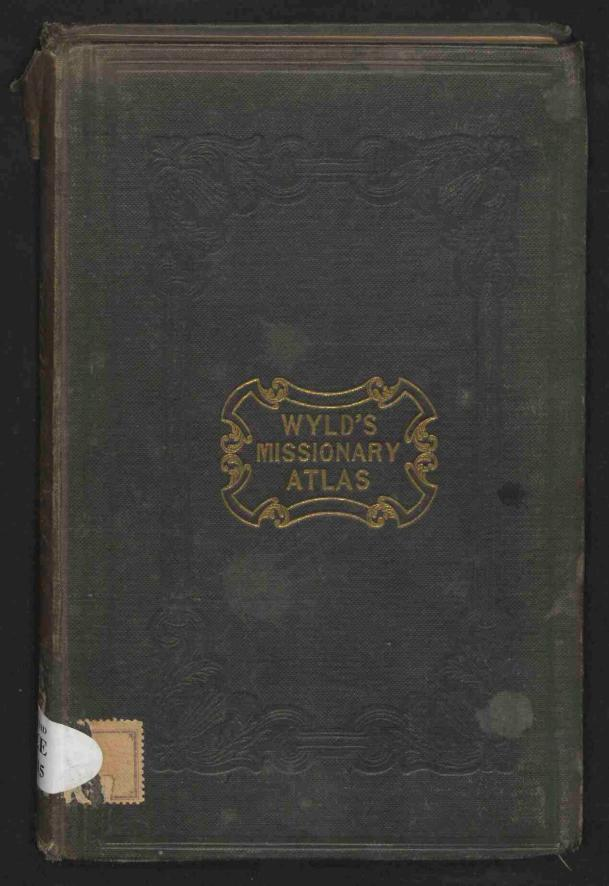


An atlas of maps of different parts of the world designed to show the stations of the Protestant Missionaries

https://hdl.handle.net/1874/391091



Ling- Genootschap te Rot


QKE 1435

Bibliotheek

NEDERL. ZENDINGSHOGESCHOOL

43 OEGSTGEEST.

UNIVERSITEITSBIBLIOTHEEK UTRECHT



Bibliotheek

NEDERL ZENDINGSHOGESCHOOL

OEGSTGEEST.

DIFFERENCE TARTS OF THE WOLLD!

THE BLATLONS

ROTTERS, TAIL TO A STURY TELLE

London:
Printed by W. Chowes and Sons,
Stamford street.



MISSIONARIES OF THE CHRISTIAN WORLD,

WHO,

AMONGST ALL PEOPLE AND IN ALL CLIMES,
.
PREACH THE GOSPEL OF CHRIST;
WHOSE ZEAL AND INTELLIGENCE

NOT ONLY SPREAD

THE RELIGION OF TRUTH,
BUT SCATTER AMONGST UNTAUGHT NATIONS

THESE "

THE BLESSINGS OF CIVILIZATION;

GEOGRAPHICAL SKETCHES OF THEIR LABOURS

ARE RESPECTFULLY DEDICATED,

BY THEIR ADMIRING FRIEND,

JAMES WYLD.

the Microscott Constitution of the Constitutio

payment like.

All I want to the same


ADVERTISEMENT.

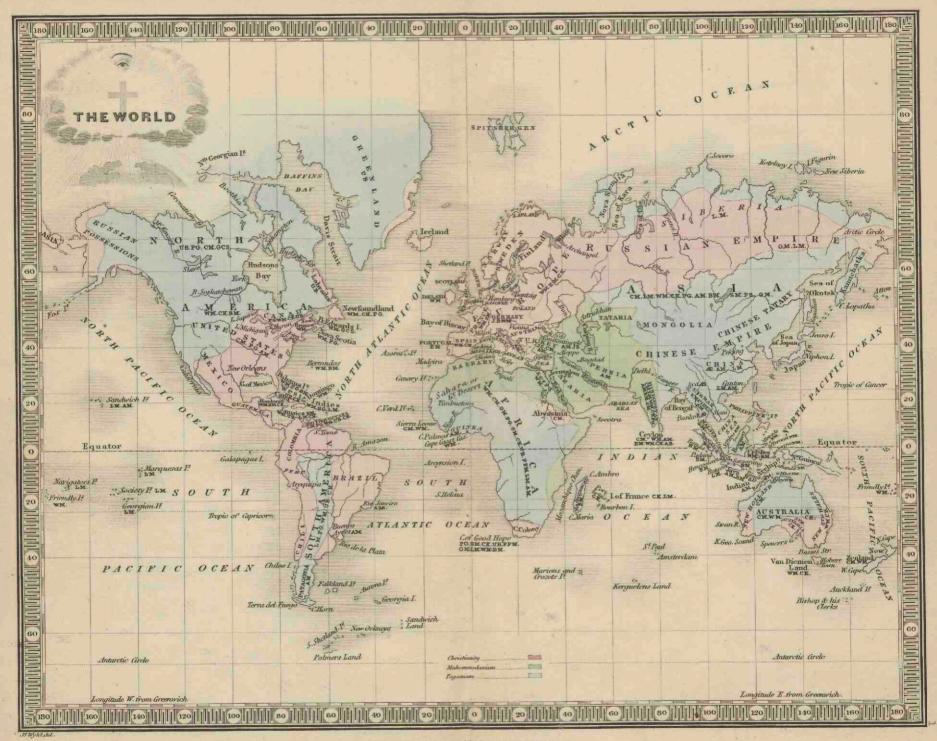
Maps have not hitherto been much used to illustrate the labours of the Christian Community; while all other classes have called geographical delineation to their aid, this numerous, if not most important class, have allowed an Art to be neglected, the most palpable, and capable of giving at a glance operations so widely distributed.

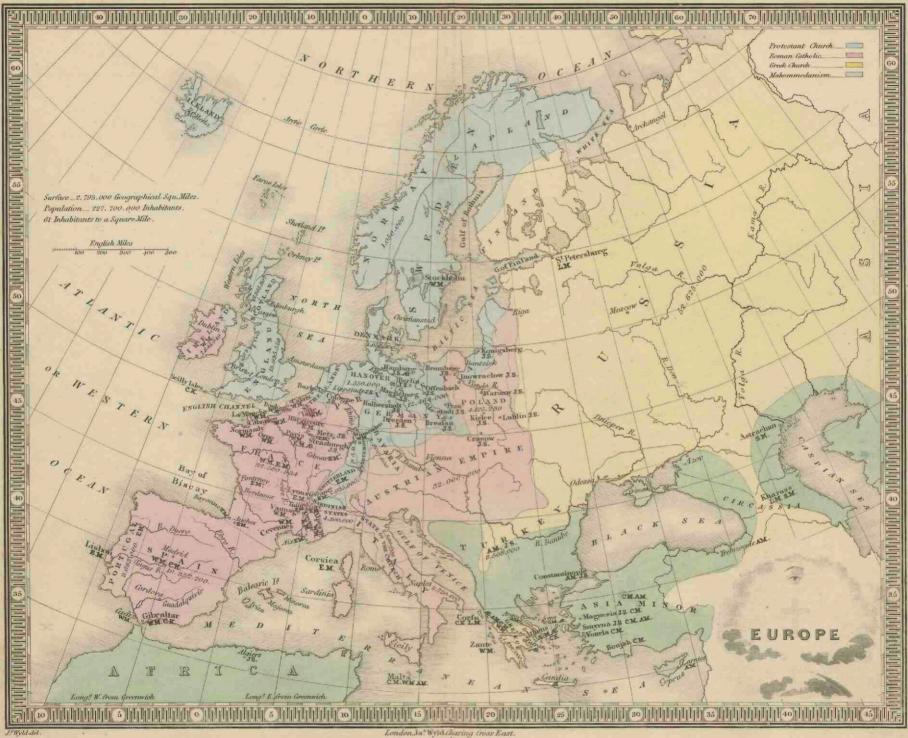
The success that has attended the Author's Map illustrative of the operations of the Bible Society, induced him to project the present publication, and if it afford a congratulatory thought to those noble minds among his fellow countrymen, at whose instigation, and by whose exertions, the seeds of truth are sown amongst the benighted nations of the heathen world—if to the public, (whose magnificent benevolence poured into the treasury of Missionary Societies enables them to effect slow but lasting changes in pagan lands,) these sketches show what the Missionary Societies have done, and what remains to be done, and by exhibiting the triumph of the past, serve as an incentive to future exertions,—then the Author will feel most proud that he has been permitted to add his mite to the great work of Missionary enterprise.

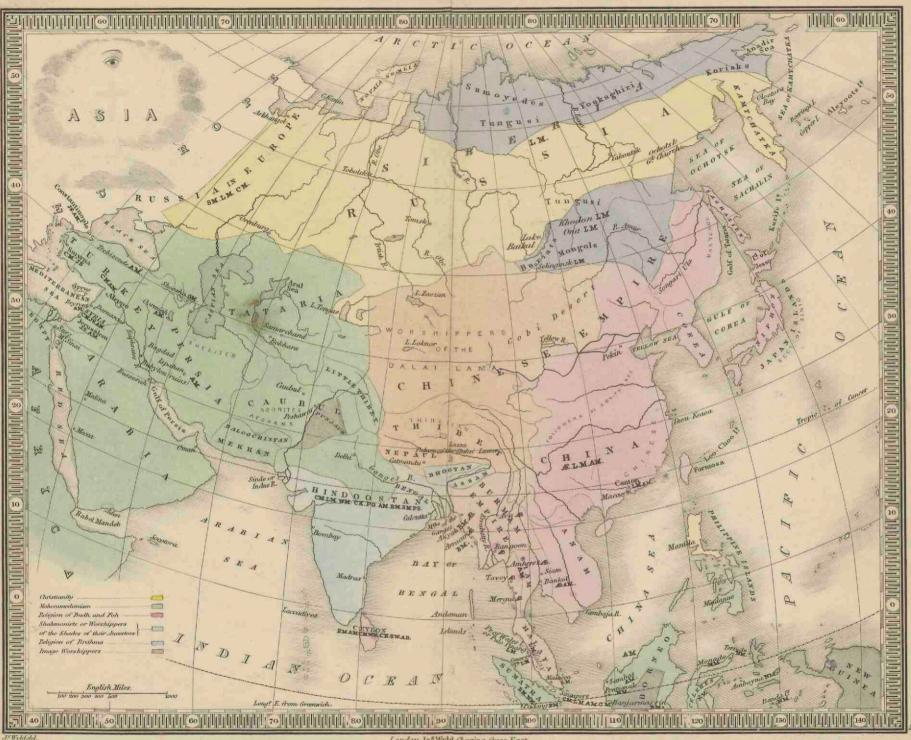
The Author did at first intend that the work should be illustrated by Statistical Tables, containing a statement of the number of Missionaries, Communicants, Attendants, &c.—but inasmuch as the number of these persons is continually changing, while the locality of the station is the same, he has preserved the unity of his first design; and as the work is intended to be a companion to the reports of the Missionary Societies, and the accounts of the Missionaries, any addition to the Stations can easily be made upon the Maps, as they from time to time occur.

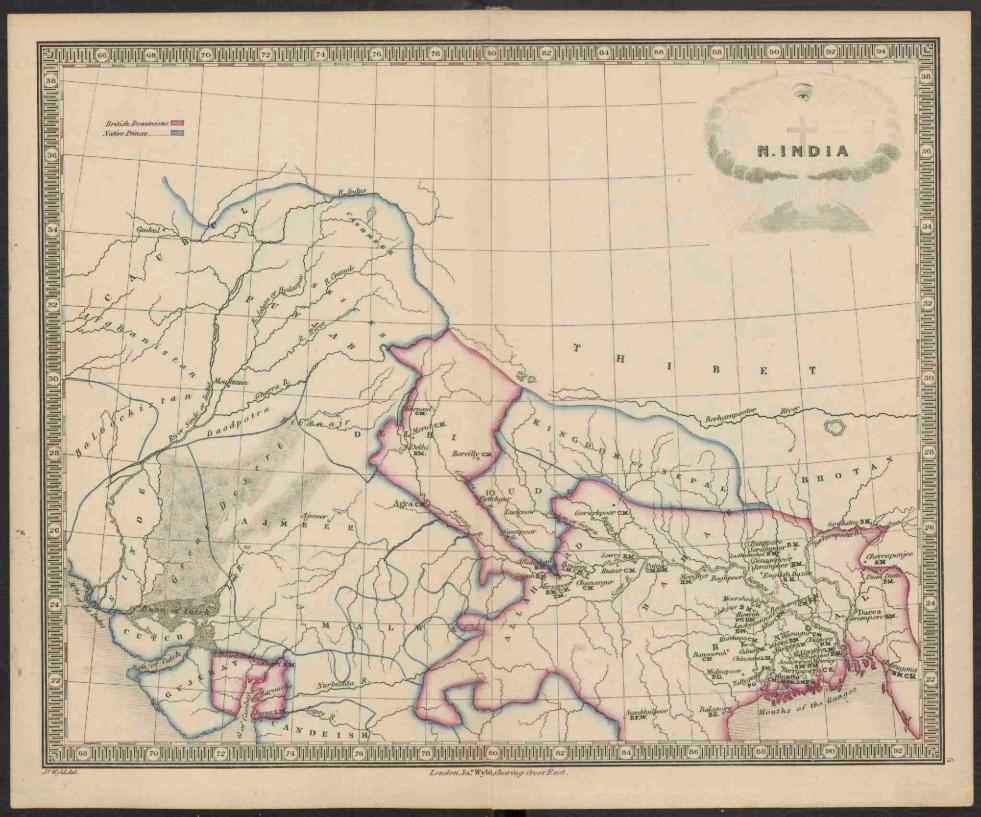
To the Rev. P. Latrobe of the Society of United Brethren, the Rev. W. Ellis and the Rev. J. Arundel of the London Missionary Society, the Rev. J. Dyer of the Baptist Missionary Society, the Rev. J. Beecham, the Rev. R. Alder, and the Rev. E. Hoole, of the Wesleyan Missionary Society, and the Rev. J. Burrowes of the European Missionary Society, the author begs to present his grateful thanks for the kind assistance they have rendered him in the compilation of the Maps.

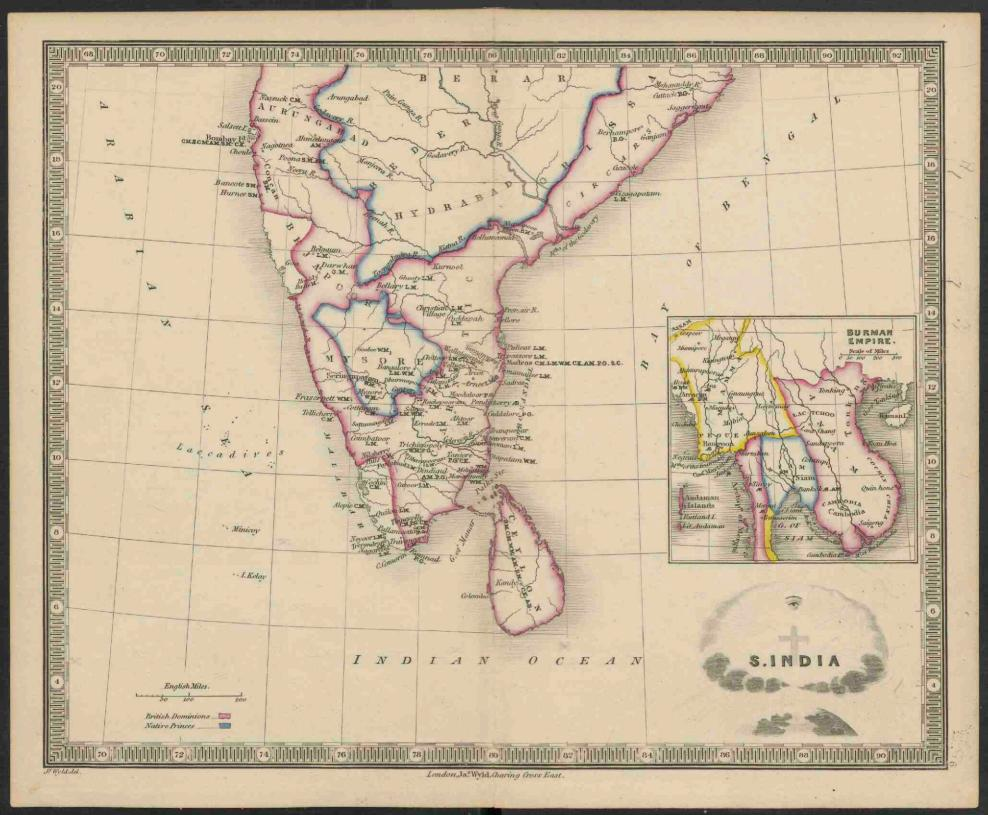


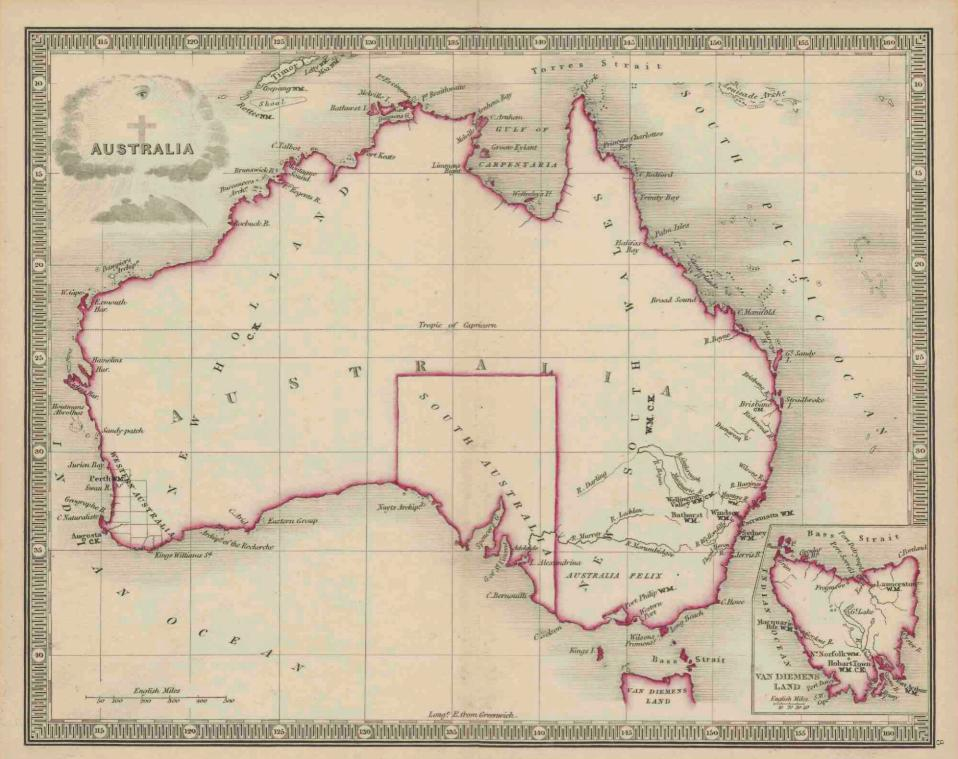


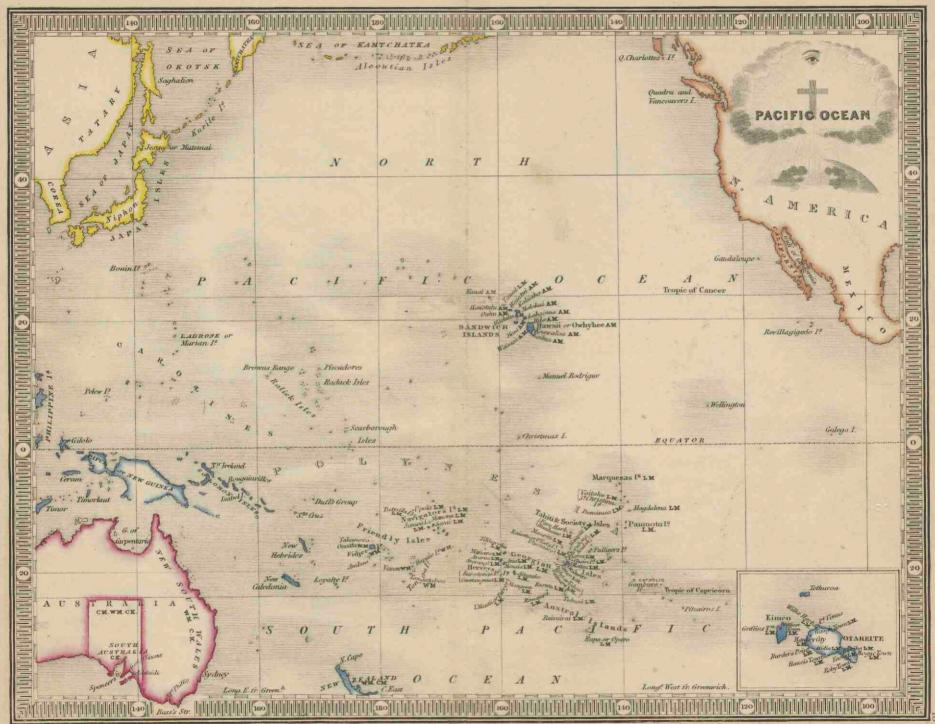


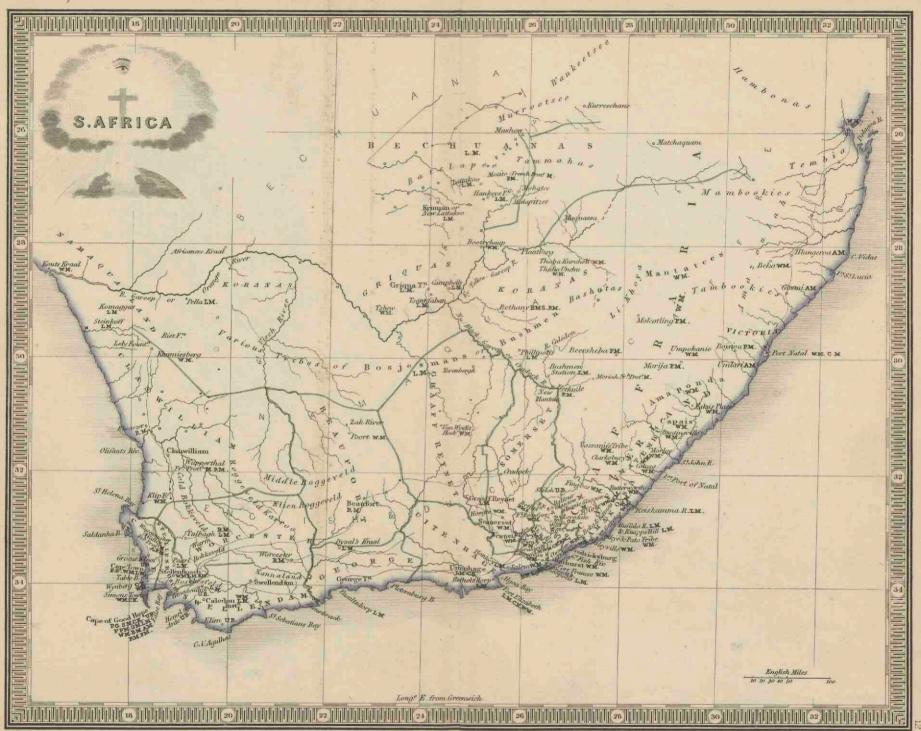


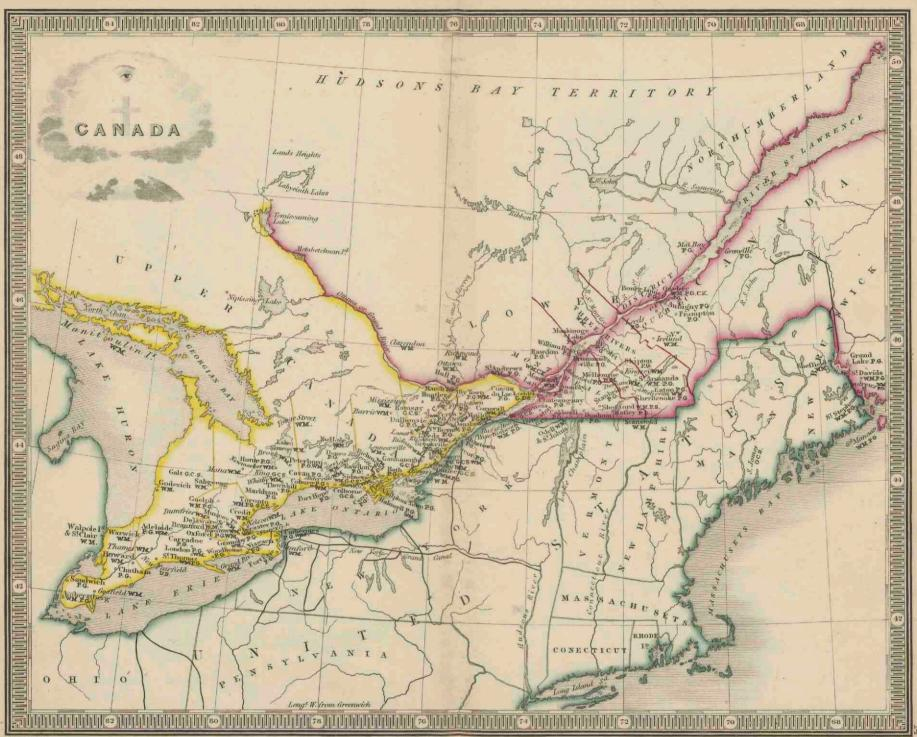


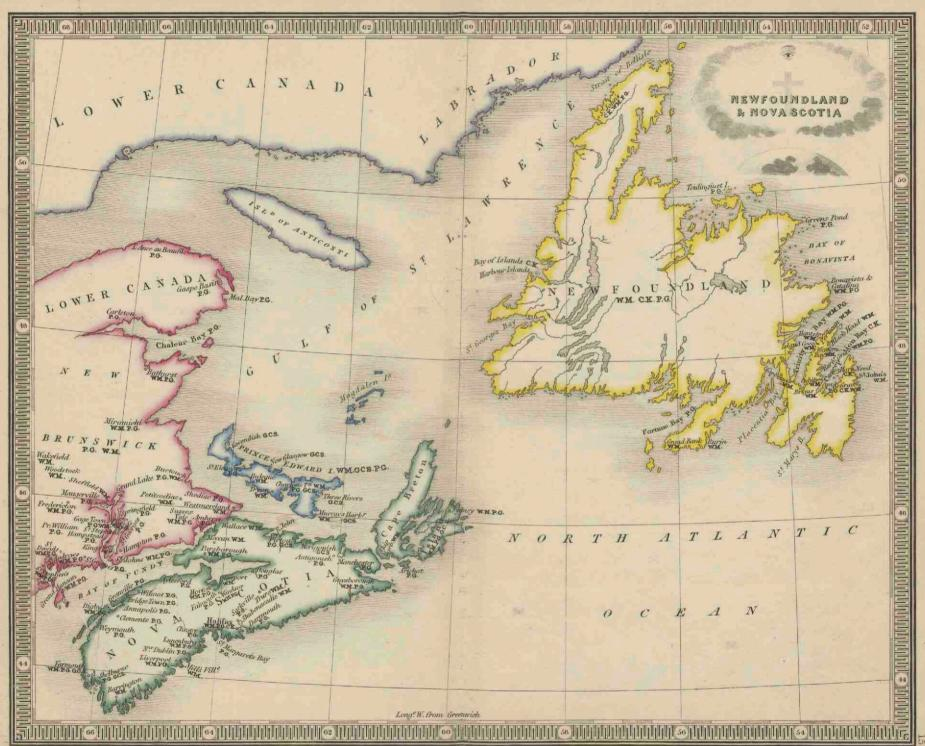


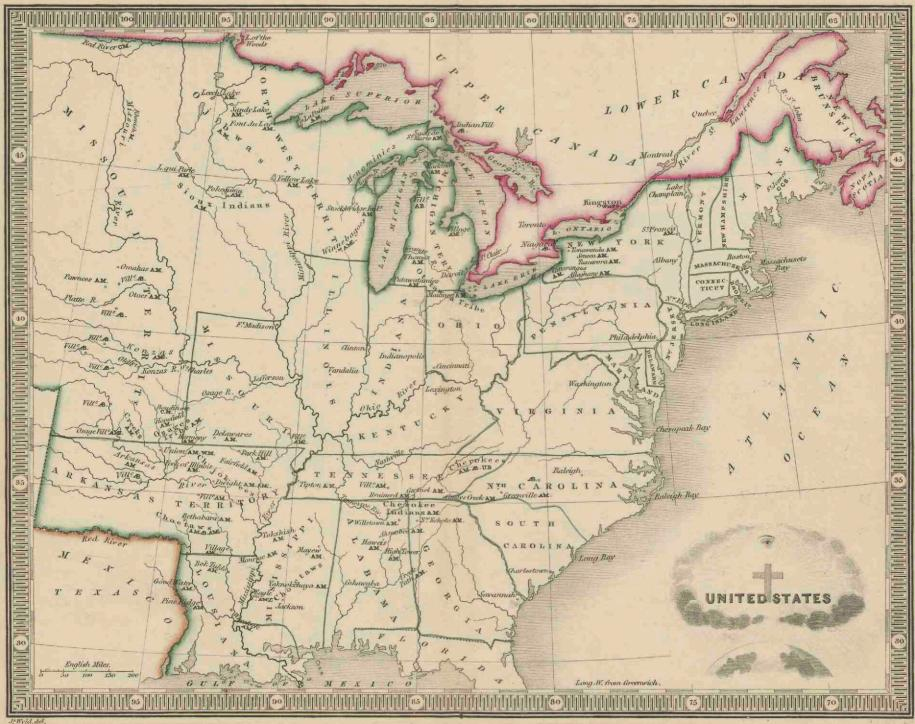


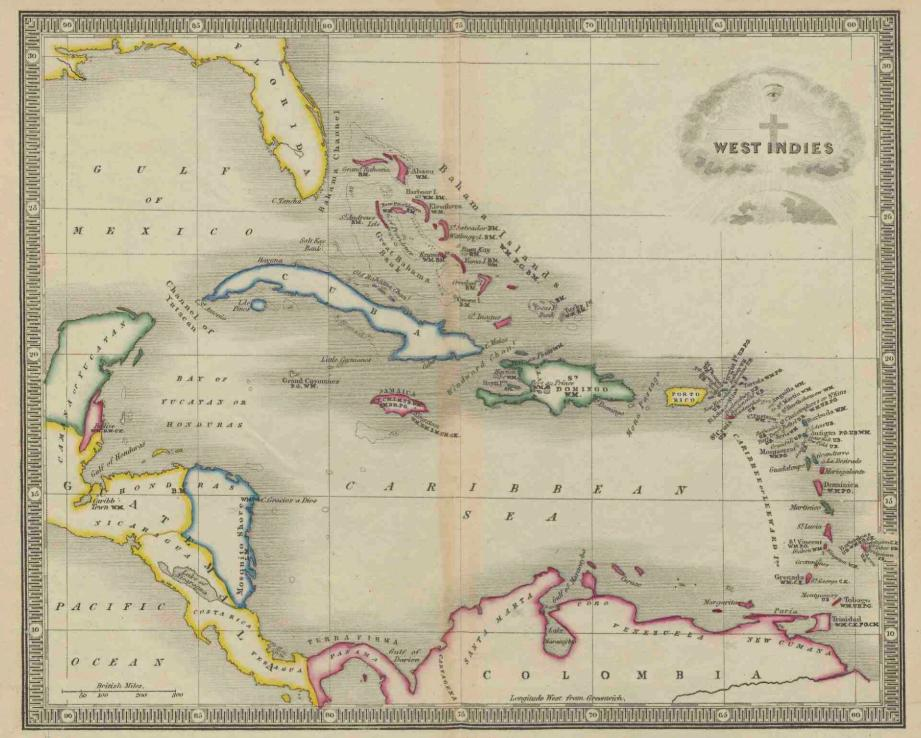


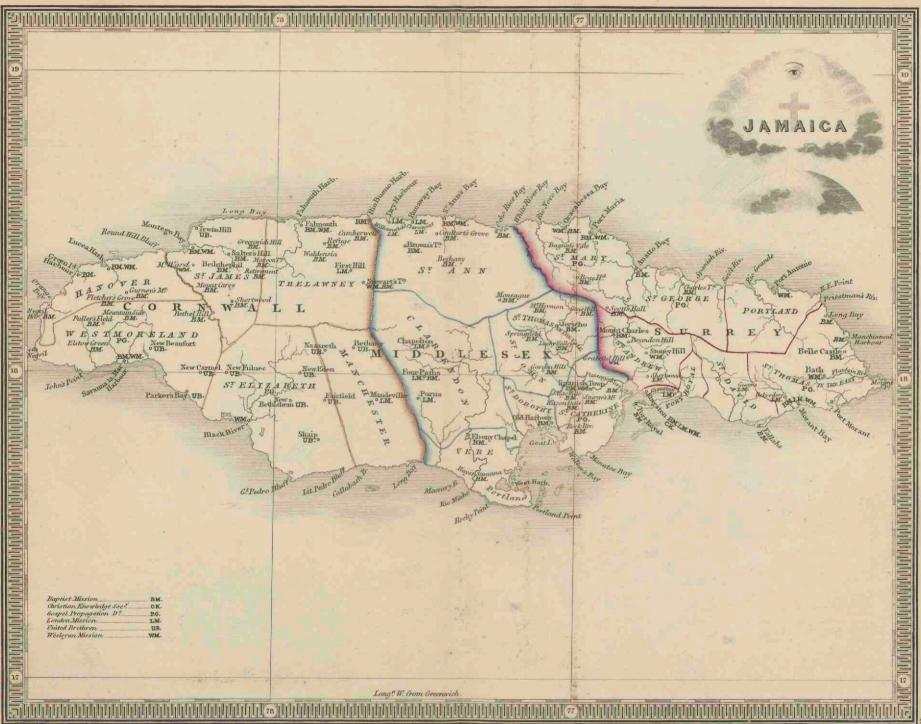


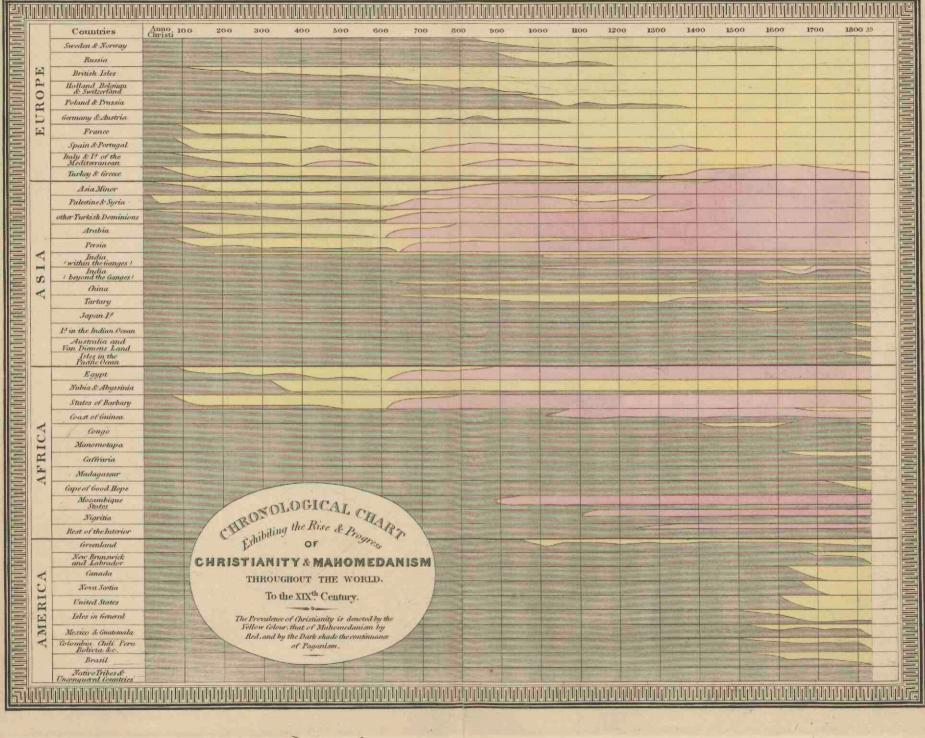
















ABBREVIATIONS USED IN THE MISSIONARY ATLAS.

African Institution								•			A. I.
American Board of Commissioner	s for	For	reig	n N	liss	ions		٠.			A. M.
American Baptist Board of Foreig	n M	issi	ons						٠	•	A. B.*
American Episcopal Church Miss	iona	ry S	oci	ety	*1	*	٠	*		*	Æ.
American Methodist Episcopal Ch	urch	Mi	ssic	nar	y S	ocie	ty	٠	* =		A. M. E.
Baptist Free Will Missionary Soc	iety									•	B. F. W.
Baptist General Missionary Societ	ty				4			*	*		B. G.
Baptist Missionary Society											в. м.
Berlin Missionary Society						*			٠	٠	B. M. S.
Christian Knowledge Society .	(4)				*			*	*	*	C. K.
Church Missionary Society .				*				٠		*	C. M.
Devon Baptist Missionary Society						٠					D. B. M.
European Missionary Society .											E. M.
German Missionary Society				4					**		G. M.
Glasgow Colonial Missionary Soc	iety					4.				٠	G. C. S.
Jews Conversion Missionary Soci	ety				٠		(4)		10		J. S.
London Missionary Society					14						L. M.
Netherlands Missionary Society											N. M.
Paris Missionary Society				140			141				P. M.
Propagation of the Gospel Missie	onar	v S	ocie	ty							P. G.
Rhenish Missionary Society .									٠,		R. M.
Scottish Church Missionary Soc	ietv	i	į.								S. C. M.
Scottish Missionary Society .											S. M.
United Brethren Missionary Soc											U. B.
Weslevan Missionary Society .			i								w M.
vvesievan Missionary Society .			7.6	.01	D.	181	1	4	- 50		



INDEK TO WYLD'S MISSIONARY ATLAS.

Station.	Country.	Society.	Latitude.	Longitude.	No. of Map.
			0 /	0 /	
Abaco Island	Bahama Islands (West Indies) London District (Canada, Upper)	W. M. P. G.	26 30 N. 43 5 N.	77 20 w. 81 40 w.	XVII.
Adolphus Town ,	Midland District (Canada, Upper)	W. M.	44 0 N.	77 0 w.	XIV.
Adowah	Anyssinia (Africa)	C. M.	10 0 N.	38 0 E.	XI.
Agnes, St.	Scilly Islands	C. K.	49 48 N.	6 24 w.	TIT.
Ahmobee	India, North Georgia (United States)	C. M.	27 10 N. 34 0 N.	78 0 x. 85 30 w.	V.
Ahtoor	India, South	L. M.	34 0 N. 11 43 N.	85 30 w. 78 45 E.	XVI.
Aitutaka	Hervey's Islands (Pacific Ocean, South).	L. M.	20 15 s.	157 30 w.	x.
Aix	France India, North	E- M.	43 30 N.	5 30 E.	II.
Sub-stations.	India, North,	В. М.	20 10 N.	92 58 E.	IV.
Krueday. Kimky-won. Arracan Town.					
	1-41 8-10			200	
Alexandria	India, South	C. M.	9 18 N. 30 45 N.	76 30 K. 29 30 E.	VI.
Algiers	Algiers (Africa, North)	W. M.	30 45 N. 36 20 N.	29 30 E.	XI.
Allahabad		C. M.	25 30 N.	81 44 E	V.
Alleghany Amherstberg	New York (United States)	A. M.	42 12 N.	77 0 w. 83 15 w.	XVI.
Amsterdam, New .	New York (United States) Western District (Canada, Upper) Berbice (Guyana, British)	P. O.	41 56 N.		XIV.
		L. M. C. K.	6 0 N.	57 0 w.	XIX.
Anatto Bay	St. Mary's, Jamaica	В. М.	18 21 N.	76 50 w. 79 50 w.	xvIII.
Ancaster	Gore (Canada, Upper)	P. G.	43 10 N.	79 50 w.	XIV.
Andrews, St	Brunswick, New (America, North)	W. M. F. G.	45 8 N.	66 58 w.	xv.
Andrews, St	Montreal District (Canada, Lower)	W. M. P. G.	45 39 N.	74 34 w.	xiv.
Anna Regina	Demerara (America, South)	W. M. U. B.	7 0 N.	58 30 w.	XIX.
Annapolis	Nova Scotia (America, North)	P. G.	44 46 N.	65 38 w.	xv.
Annemaboe Antigonish	Ashantee (Coast of Guinea)	W. M.	5 30 N.	0 15 w.	XI.
Antrim	Nova Scotia (America, North) Ireland	P. G. W. M.	45 34 N. 54 45 N.	62 5 w. 6 18 w.	XV.
Arabian Coast	Demerara (America, South)	W. M.	6 35 N.	58 5 w.	XIX.
Arichat	Cape Breton (America, North)	P. G.	45 30 N.	60 50 w.	xv.
Arkansas (Tribe of) Armand's, St	Arkansas Territory (United States). Three Rivers District (Canada, Lower).	A. M. W. M.	35 45 N. 45 35 N.	96 30 w. 71 45 w.	XVI.
	Time Mivers District (Camital, Lower).	P. O.	30 00 E.	71. 43 W.	ALV.
Armednuggur	India, South	A. M.	19 10 N.	74 40 E.	VI.
Arnee	India, South	L. M.	12 42 N. 18 0 S.		VI.
Arracan Town	Georgian Islands (Pacific Ocean, South). Burman Empire	L. M. A. B.	18 0 s, 20 35 N.	THE STATE OF THE S	X.
		B. M.	20 00 11.	- 10 S.	
Arull	India, South	L. M.	12 50 N.	78 30 E.	VI.
Astrachan Athens	Russia	S. M.	46 30 N.		11.
Attitudes	dieece	A. M.	38 15 N.	23 45 в.	II.
		C. K.			
Athlone	Ireland	W. M.	53 26 N.		m.
Atui	Hervey's Islands (Pacific Ocean, South) Burman Empire	L. M.	19 0 s. 22 15 n.	The same of the sa	HI .
Avarua	Georgian Islands (Pacific Ocean, South)	A. H. L. M.	22 15 N. 18 0 s.	200	IV.
Aubigny	Quebec District (Canada, Lower)	P. O.	46 40 N.	71 9 w.	XIV.
Aughadowey	Ireland	W.M.	54 57 N.	6 40 w.	III.
Augusta	Australia, Western	C. K. P. G.	34 12 s. 45 6 n.		VIII.
(7)	(Timerian, Protein) 1	1.0.	U N.	w. w.	XV.
B.	0.3	300	-	250 11 11	
Baddagamme Bagnal's Vale	Ceylon St. Mary's (Jamaica)	C. M.	7 21 N. 18 25 N.		VII.
Balieboro	Ireland	B. M. W. M.	18 25 N. 53 57 N.	1	XVIII.
Balfour	Amakosa (Africa, Southern)	G. M.	32 35 s.	26 50 E.	XII.
Ballinasloe	Ireland	W. M.	53 24 N.	8 18 w.	III.
Ballymenagh Banagher	Ireland	W. M. W. M	54 50 N. 53 19 N.	6 21 w.	III.
Bancoorah	India, North	C. M.	23 8 N.		UI.
Bancote	India, South	S. N.	17 40 N.	73 10 B.	VI.
Banda Island	Samatra (East India Islands)	N. M.	2 0 8.		T.
Bangalore	India, South	L. M.	13 0 N.	77 38 E.	VI.
Bankok	Siam, Kingdom of, (Burman Empire) .	А. В.		101 30 E.	v.
Barbados	West Indies	U. B.	13 20 N.	THE RESERVE OF THE PERSON NAMED IN	XVII.
		W. M.			
Barbuda Island	West Indies	P. G.	17 40 N.		

Station.	Country.	Society.	Latitude.	Longitude.	No. c Map
			0 1	Ω ,	
Sareilly	India, North	C. M.	28 29 N.	79 35 E.	v.
Bare Need	Newfoundland	C. K.	47 49 N.	53 50 w.	xv.
Barrington	Nova Scotia (America, North)	W.M.	43 41 N.	65 35 w.	xv.
	India Month		29 35 K.	88 50 B.	v.
Sarripore	India, North	P. G.			XVII.
lasse Terre	St. Christopher's Island (West Indies) . Island of Java (East India Islands)	U. B.		62 45 W.	I.
Satavia	Island of Java (East India Islands)	L. M.			
Bath	Midland District (Canada, Upper)	P. G.	44 8 N.	76 45 w.	KIV.
Bath . ,	Jamaica	W.M.	18 0 n.	76 10 w.	XVIII
Bathurst	Albany (Africa, South)	W. M.	33 30 s.	26 40 B.	XII.
Bathurst	Brunswick, New (America, North)	W.M.	47 37 N.	65 40 w.	XV.
		P. O.			
Sathurst	New South Wales (Australia, Eastern).	W. M.	33 30 s.	148 45 E.	VIII.
lathurst	Sierra Leone (Africa, West Coast)	C. M.	8 27 N.	13 12 w.	XI.
		W. M.			
latticalca	Ceylon	W. M.	7 43 N.	81 47 K.	VII.
atticotta	Ceylon	A. M.	9 46 N.	80 12 K.	VII.
Beauharnois	Montreal District (Canada, Lower),	Q. C. S.	45 1 N.		XIV.
	Newfoundland	C. K.	49 4 N.	74 16 w. 58 30 w.	XV.
ay of Islands					п.
earne (Authes) .	France	K. M.	43 21 N.		
leaufort Fort	Neutral Ground (Africa, Southern)	W. M.	32 47 s.	26 32 E.	XII.
lechunanas	Africa, Southern	Ji. M.	27 0 s.	25 0 E.	XII.
ledeque	Prince Edward's Island (America, North)	W. M.	46 20 N.	63 35 w.	XV.
lelgaum	India, South	T. M.	15 58 N.	74 45 E.	VI.
elize	Honduras Bay, (America, North)	W.M.	16 0 N.	89 0 w.	XIII.
and the second		H. M.			1
		C. H.		Secret Land	1 10
Bellary	India, South	L. M.	15 0 N.	76 40 z.	VI.
Belle Castle	St Thomas in the Past Tamaias	B. M.	18 5 N.	76 5 w.	XVIII
Sub-station.	St. Thomas in the East, Jamaica	De ally	10 W.	70 U W.	NAME OF THE OWNER, OF THE OWNER,
Long Bay.	The second secon				
Long Bay. Estate Visited.					
Amity Hall.				00 00	
Belligam	St. Thomas in the East, Jamaica St. Thomas in the East, Jamaica	W. M.	6 0 N.	80 30 E.	VII.
Belvedere	St. Thomas in the East, Jamaica	L. M.	17 56 N.	76 18 w.	XVIII
Benares	India, North	C. M.	25 27 N.	82 56 E.	19
charce		L. M.			
		B. M.			
Daniel Land	Compton (Dark India Islanda)	B. M.	5 0 s.	105 0 E.	E.
Beneoolen	Sumatra (East India Islands) Guyana, British (America, South)		6 0 N.	57 0 w.	XIX.
Berbice	Guyana, Dritish (America, Sonin)	P. G.			v.
Berhampore	India, North.	L M.			
Berlin	Prassia	J. S.	52 30 N.	13 20 в.	II.
Bermudas Islands.	North Atlantic Ocean	W. M.	32 0 N.	65 30 w.	XIII.
		B. M.			
		P. G.			
Bethabara	Arkansas Territory (United States)	A. M.	34 10 m.	94 10 w.	EVI.
Bethany.	St. Ann's, Jamaica	B. M.	18 22 N.		XVII
Pothers.	St. John's Island (West Indies)	п. в.	19 0 N.	77 95 w. 64 45 w.	XVII
Bethany			18 5 N.	77 45 w.	XVII
Bethany	Manchester, Jamaica	U. B.	17 24 N.	62 54 w.	XVII
Bethel	St. Ettis island (West Indies)	U.B.	17 30 N.		XVII
Bethel	St. Christopher's Island (West Indies) .	B. B.			XVII
Bethel Hill	St. Kitts Island (West Indies) St. Christopher's Island (West Indies) Westmorland, Jamaica.	В. М.	18 10 N.	78 15 w.	100000000
Bethelsdorp .	Uitenage (Africa, Southern)	Le. M.	33 52 s.	25 28 E.	XII,
Bethesda	St. Christopher's Island (West Indies) .	U.B.	17 35 N.	62 50 w.	XVII
Bethtephil	St. James, Jamaica	H. M.	18 20 N.	78 10 sv.	XVII
Beyront	Syria	A. M.	34 30 N.	78 10 w. 35 58 E.	IV.
Biabou	St. Vincent Island (West Indies).	W. M.	13 15 N.	61 7 w.	XVII
Diaham's Callery	Diogogo of Calcutta (India North)	P. O.	22 30 N.	88 35 E.	V.
Bishop's College	Diocese of Calcutta (India, North)	100000000		53 12 w.	XV.
Black Head .	Newfoundland	W. M.	48 4 N.	50 12 W.	XVI
Black River	Jamaica	W. M.	17 50 N.	78 5 w. 150 19 w.	
Blest Town (Eime	Society Islands (Pacific Ocean, South) .	L M.	17 28 s.	150 12 w.	X.
Island)		1		Water Control	
Blyendaal (Orang	Berbice (Guyana, British)	I., M.	6 25 N.	57 35 w.	XIX
Chapel)	Laste in Cast und Control			100	1
Bogue Town (Ot	- Georgian Islands (Pacific Ocean, South)	L. M.	17 50 s.	140 15 w.	X.
heite)					-
Bombay Island	India, South	A. 36	18 55 N.	72 50 m.	VE.
Douttou's Island	India, South	8. M.	10 00 11,	7. 00 2.	1
	THE RESERVE OF THE RE		1 224	1 2 2	1
	The second second second second	C. E.			
	n2 0 11 3	C. M.	100.00	50 30	1
Bonavista and Ca	- Newfoundland	W. M.	48 45 N.	53 10 w.	XV.
talina	A D C C C C C C C C C C C C C C C C C C	P. G.	ALTERNATION OF THE PARTY NAMED IN	1 3 1 2	
Bootschaup	, Koranas (Africa, South)	W. M.	28 2 s.	25 2 E.	XII.
	Society Islands (Pacific Ocean, South)	T. 31	16 45 s.	148 30 w.	The state of
Bornhorn (Hamilah)	Post India Islands	J. M.	0 0 -		T.
Borabora (Beulah)	. East India Islands	A. M.	The second second		XII.
Borabora (Beulah) Borneo Island		To Ma		19 0 к.	11 (00) (00)
Borneo Island . Boschesfeld (Distr) Africa, South			23 45 E.	MII
Borabora (Beulah) Borneo Island . Boschesfeld (Distr	. Graaff Reynet, North (Africa, South)	D. M.	30 15 s.		
Borabora (Beulah Borneo Island Boschesfeld (Distr Bosjesmans	. Graaff Reynet, North (Africa, South)	D. M.		95 30 w.	XVI
Borabora (Beulah) Borneo Island . Bosehesfeld (Distr Bosjesmans . Boudinott	Granf Reynet, North (Africa, South), Missouri Territory (United States),	O. M.			XVI
Borabora (Beulah) Borneo Island . Boschesfeld (Distr Bosjesmans . Boudinott . Boujah .	Graaff Reynet, North (Africa, South) Missouri Territory (United States) Asia Minor	C. M.	37 30 N. 36 30 N.	95 30 w.	
Borabora (Beulah) Borneo Island . Boschesfeld (Distr Bosjesmans . Boudinott	Granf Reynet, North (Africa, South), Missouri Territory (United States),	O. M.	37 30 N. 36 30 N.	95 30 w. 28 50 E.	II.

9	NAME OF TAXABLE PARTY.			ORINA PROPERTY.	-	-	-	revision in	1	No. of
	Station.	Country.	1	Society.	Lati	tude.	Long	ltud	e.	No. of Map.
	Diagon.		-		0		0	,	-	
				P. O.		50 W.	75	30	our I	XIV.
	Boyne, New	Johnstown (Canada, Upper)		B. M.		19 N.	77	0	W.	XVIII.
		St. Mary, Jamaica	1	A. M.	35	10 N.	89	DEC.		XVI.
	Brainerd	St. Andrew's, Jamaica		B. M.	18	7 N. 0 N.	76 17			XVIII.
	Breslaw	Prussia		J. S. U. B.	51	6 N.	59			XVII.
	Bridgetown	Barbadoes Island (West Indies) Nova Scotia (America, North)		P. G.		55 N.	65		W.	xv.
	Bridgetown	Newfoundland	1	W. M.	47	34 N.	53	45		XV,
	Brigus	Johnstown (Canada, Upper)		P. G.	44	35 N.	75	40	W.	XIV.
				G. C. S. W. M.						
	-	Prussia		J. S.	53	30 N.	17	45		II.
	Bromberg Brown's Town	St. Ann's, Jamaica		B. M.	18	25 N.	77	35	w.	XVIII.
	Sub-station		1	ATTE			4 4			
	Bethuny.	*** ** **	1	C. K.	49	57 N.	6	24	W.	III.
	Bryher	Scilly Islands Amakosa (Africa, Southern)		L. M.	32	50 B.	27	55	B.	XII.
	Buffalo River and Knapp's Hill	Military Carriery Downson,			0.7	20 в.	22	10		XII.
	Buntingville	Amaponda (Africa, Southern)		W.M. L.M.	31	45 s.	149		W.	X.
	Burder's Point (Ota-	Georgian Island (Pacific Ocean, South)	1	Jan Min	4.8	20 31				
	heite)	India, North	b	C. M.	23	17 N.	87 55	55		V.
	Burdwan	Newfoundland		W.M.	47 23	0 N	55 89	30		XV-
	Burisaul	India, North	1	B. M.	20	34 N.	Dil	200	E	
	Sub-stations.		1		-		-			
	Sugurdeep. Shagurdee.						0.0	20		
	Bushmen Station .	Hottentotia (Africa, Southern)		L. M.	30	18 s. 10 s.	26		E.	XII.
	Butterworth	Amakosa (Africa, Southern)	1	W. M.	25	30 N.	83		K.	V.
	Buxar	India, North	1	B. M.	6	56 N.	80	9	ĸ.	VII.
	By Town	Ceylon Bathurst (Canada, Upper)		P. G.	45	20 N	75	30	W.	XIV.
				W.M.			1			100
	C.	Rohama Islands (West Indies)	1	в. м.	21	45 N.	78		w.	XVIL
	Cairo	Bahama 1slands (West Indies) Egypt (Africa, North)		C. M.	30	0 N.	31		E.	XI.
	Calais	Rennee		W. M.	50	30 M.	88	45	E.	II.
	Calcutta	India, North	-	C. M.	22	Old Dir	00	00	Serie!	
			1	B. N.	100					
				8. M-			-		-	
				P. G.			#			
	22.0	rom Nauth		B. M.	22	30 N.	88	35	E	V.
	Calcutta	India, North	1				-			
	Jeendagote.				100		1			1
	Debeepoor. Balurampoor.		1				1			1
	Makharya		1		1		1			
	Madpore, Caldwell	Montreal District (Canada, Lower) .		P. O.	45	1 N.	73		W.	
	Caledon Institution	George (Africa, South)		L. M.	33	57 s. 15 N.	61	10	K.	XVII.
	Calliaqua	St. Vincent Island (West Indies) .	-	P. G.	13	12 N.		15		
	Caltaraugus	New York (United States) Ceylon	:	W. M.	6	36 N.	81	2	Б.	VII.
	Caltura	France		W.M.	49	0 N.	0	13	W.	II.
	Camberwell .	Trelawney, Jamaica	00	H. M.	18 28	28 N. 48 S.	77	28	E.	XII.
	Campbells	Griquas (Africa, Southern)		L. M.	6	45 N.	58	1.E	w.	XIX.
	Canal, No. 1 . Canarese Dept.	India, South		W.M.	13	0 N.	77	38	3 E.	VX.
	Candy's Creek	Carolina, North (United States) .		A. M.	35			30) w.	
	Cannanogue .	Midland District (Canada, Upper) .	*	G. C. S.	23	20 N.	114	01) K.	iv.
	Canton	China		A. M.						
	Capais	. Amaponda (Africa, Southern)	4	W. M.	31		99) E.	XII.
	Cape Breton Islan	d America, North	4	O. C. S.	61	0 N			0 w	
	Cape Coast Castle	Ashautee (Coast of Guinea)		W.M.	0	00 .4				
	Cape Town	. The Cape (Africa, Southern)		W.M.	33	54 s.	18	2	0 E.	XII.
	Capo Zona .			L. M.	45	41 N	5	3 5	5 w	xv.
	Carbonear	Newfoundland		W. M.	14	58 N	. 8	1 5	0 w	. XVII.
	Caribb Town . Carlton Place .	Guatemala (America, North)		P. G.	45	9 N	. 7	5 5	0 w	. XIV.
	Carleton	Brunswick, New (America, North) . Tennessee (United States)		P. 0.	48				5 W	
	Carmel	. Tennessee (United States)	18	A. M.	38				5 E	
	Caroor	India, South London District (Canada, Upper)		P. G.	45	50 N	, 8	0 4	6 W	. XIV.
	Carradoc	Midland District (Canada, Upper)		P. G.	4	55 N	. 7		W O	
	Castlereagh.	. Ireland	6	W. M.	5	3 47 N	3 1 3	8 2	25 W	. III.
			curs	diameter.	Marine I	-	-	- CHANGE	at the	-

Station,	Country.	Society.	Latitude.	Longitude.	No. of Map.
Catherine, P. of St. Catherines, St.	Jamaica	P. G. P. G. W. M.	17 55 N. 43 8 N.	77 0 w. 79 7 w.	XVIII.
Cavan Cavan	Ireland Newcastle District (Canada, Upper) Prince Edward's Island (America, North) India, North	W. M. P. G. G. C. S. P. G.	54 4 N. 44 11 N. 46 48 N. 26 25 N.	7 30 w. 78 18 w. 64 5 w. 80 20 s.	III. XIV. XV. V.
Caymanes Island, Grand Cedar Hall Celebes Island	Mest Indies	P.G. W.M. U.B. N.M.	19 20 N. 17 6 N. 0 0 —	81 20 w, 61 55 w. 120 0 s.	XVII.
Cevennes Chain Island, or	France	A. M. W. M. L. M.	43 0 n. 18 30 s.	8 0 g. 148 0 w.	II.
Ana. Chaleur Bay Chambly Chapelton Charlestown Charlotte Charlotte Town	Canada, Lower Montreal District (Canada, Lower) Clarendon, Jamaica St George, Jamaica Sierra Leone (Africa, West Coast Prince Edward's Island (America, North)	P. G. P. G. L. M. B. M. C. M. W. M.	48 0 n, 45 25 n, 18 6 n, 13 18 n, 8 26 n, 46 18 n,	65 0 w. 73 8 w. 77 30 w. 76 39 w. 13 11 w. 63 2 w.	XV. XIV. XVIII. XVIII. XI.
Chateauguay Chatham Cherokee Indians . Cherokees (among	Montreal District (Canada, Lower) Western District (Canada, Upper) Georgia, United States Tennesses, United States	P. G. G. C. S. P. G. P. G. A. M. U. B.	45 17 n. 42 25 n. 34 45 n. 36 12 n.	78 20 w. 82 18 w. 85 0 w. 83 15 w.	XIV. XIV. XVI.
the) Cherraponjee Chester Chimsura Chittagong	India, North	S. M. P. G. L. M. C. M. B. M.	25 10 N. 44 32 N. 22 50 N. 22 20 N.	91 32 k. 64 15 w. 88 30 E. 93 2 E.	V. XV. V. V.
Chicketaws (Tribe of)	India, South Arkansas Territory, United States	L. M. A. M.	13 10 N. 34 0 N.	79 0 E. 94 0 W. 78 55 E.	VI. XVI.
Christian Village . Christina Id., Sta. (Vitahu.) Chumie	India, South Marquesas Island (Pacific Ocean, South) Neutral Ground (Africa, Southern)	L. M. L. M.	14 30 N. 9 30 s. 32 40 s.	140 0 w. 26 50 x.	VI.
Chunargar Cingalese District . Clair, St., and Walpole.	India, North . Ceylon Western District (Canada, Upper)	C. M. W. M. W. M.	25 10 N. 6 25 N. 42 52 N.	83 0 K. 80 35 E. 82 38 W.	v. vii, xiv.
Claremont	St. Ann's, Jamaica . Jamaica . Amatembn (Africa, Southern) . Nova Scotia (America, North) . Neutral Ground (Africa, Southern) . Newcastle District (Canada, Upper) .	T., M., W. M., W. M., P. G., W. M., P. Q.,	18 30 N. 18 0 N. 31 42 S. 44 38 N. 33 15 S. 43 59 N.	77 32 w. 70 25 w. 28 10 r. 65 42 w. 27 2 r. 78 10 w.	XVIII, XVIII, XVII. XVII. XII. XIV.
Cochin	India, South	W. M. C. K. E. M. L. M. G. C. S.	9 50 N. 13 20 N. 47 0 N. 11 0 N. 43 58 N.	76 30 E. 59 25 W. 6 50 E. 77 0 E. 77 58 W.	VI. XVII. II. VI. XIV.
Collingham	Albany (Africa, Southern) France Prussia Ceylon	W. M. E. M. J. S. W. M.	33 30 s. 48 10 n. 51 15 n. 7 0 n.	26 10 E. 7 30 E. 7 15 E. 79 56 E.	XII. II. VII.
Colombo Sub-statlons, Slave Island, Hangwella, Byamville, Matelle,	Ceylon	B M.	7 0 N.	79 56 E.	VII.
Kottigha-Watta. Combaconum Out-stations. Trivascloor. Ayyempetiah. Caroopoor.	India, South	L. M.	10 53 N.	79 25 к.	VI.
Ammenpettah. Comber Concention Bay . Constantinople .	Ireland India, South, Newfoundland Turkey in Europe	W. M. S. M. C. K. J. 8.	54 32 N. 17 40 N. 47 35 N. 40 58 N.	5 50 w. 73 20 E. 52 45 w. 28 55 s.	III. VI. XV.
Coomassie	Ashantee, Coast of Guinea	A. M. W. M.	7 0 N.	2 0 w.	XI.

		MINISTERNA PROPERTY.	NAME OF TAXABLE PARTY.	-	No. of
	Country.	Society.	Latitude.	Longitude.	Map.
Station.	Countries			0 1	-
Control of the last of the las			0 /		II.
Corfu	Mediterranean Sea	L, M.	39 30 N.	19 50 E.	II.
Contract of the contract of th		C. K.	45 3 N.	74 40 w.	XIV.
Cornwall	Ottawa, Eastern (Canada, Upper) . •	W. M.	20 0 111		
	Mediterranean Sea	E. M.	42 0 N.	9 0 E.	17.
Corsica, Island of . Cossipore	Calcutta (India, North)	C. K.	22 30 N.	88 35 E. 74 30 w.	V.
Coteau du Lac	Calcutta (India, North)	P. G.	45 20 N. 31 55 s.	74 30 w. 28 30 E.	XIII
Cotosa	Amatembu (Africa, Southern)	W.M.	31 55 s. 6 55 N.	80 2 E.	VII.
Cotta	Ceylon	Co-sus	30. 100. 110		i i
	India, South	C. M.	11 50 N.	75 48 E.	VI.
Cottayam	St. Ann's, Jamaica	В. М.	18 29 N. 6 30 N.	77 28 w. 57 30 w.	XVIII.
Coverntyn Coast,	Berbice (Guyana, British)	L. M.	6 30 N.	07 00 111	
(Albion Gampel.)	o to d	J. S.	50 3 N.	20 15 E.	H.
Cracow	Poland	W. M.	43 30 N.	79 33 w.	XIV.
Credit	Canada, Upper Georgia (United States)	A. M.	32 30 N.	85 30 w. 96 45 w.	XVI.
Creeks	Missouri Territory (United States) .	Α. Μ.	36 45 N. 47 30 N.	53 39 w.	XV.
Cubitts	Newfoundland	W. M.	47 30 N. 11 45 N.	79 45 E. 78 55 E. 88 20 E.	VI.
Cuddalore	India, South	J. M.	14 30 N.	78 55 E.	VI.
Culdapah	India, South.	G- M-	23 12 N.	88 20 E.	V-
Culna	India, North	B. M.	23 8 N.	88 30 K.	v.
D.	Nova Scotia (America, North)	P. G.	44 37 N.	63 25 w.	xv.
Dartmouth	Brunswick, New (America, North) .	W. M.	45 30 N.	67 7 w.	XIV.
David's, St		P. G.	36 45 N.	92 30 w.	XVI.
Delawares	Missouri State (United States)	A. M.	36 45 N. 28 40 N.	77 15 E.	V.
Delhi	Levelin North	B. M. P. G.	6 0 N.	58 20 w.	XIX.
Demerara	Guyana, British (America, South) . Guyana, British (America, South) .	W. M.			XIX.
Demerara (Arabian Coast.)			e 00	58 20 w.	XIX.
Demerara, Bartica	Guyana, British (America, South) .	. C. M.	6 30 N.	30 20 W	212.
Point	The state of the s	L. M.	-10 45 N.	77 38 E.	VI.
Dhayapooram	India, South	I. M.	12 10 N.	77 38 E. 78 12 E. 81 0 E.	VI.
Dhurmapoory	India, South	. H. M.	25 18 N.	81 0 E.	V.
Digali	Nova Scotia (America, North)	, P. G.	44 40 N. 25 30 N.	65 50 W. 88 50 E.	v.
Dinagepoor (Se	India, North	. B. M.	20 00 N	00 00 25	
rampoor)	Marquesas Is. (Pacific Ocean, South)	L. M.	9 30 s.	140 0 w	
Dominica Island Dominica Island	West Indies		15 30 N.	61 25 w.	XVII.
Dominica Island		P. G. W. M.	54 40 N.	8 1 w	III.
Donegal	Ireland Nova Scotia (America, North)	P. G.	45 19 N.	63 30 w	XV.
Doug'as	Newcastle District (Canada, Upper)	P G.	44 25 N.	78 0 w	
Douro	Ireland	. W. M.	54 20 N. 51 0 N.	5 45 W 13 30 E.	. III.
Dresden	Saxony, Kingdom of	. J. S. E. M.	51 0 N. 44 40 N.	5 90 m	
Drome, Depart, of			45 50 N.	72 20 w	
Drummondville	. Three Rivers District Connaud, Lower	, L. M.	18 30 N.	72 20 w 77 35 w	, XVIII.
Dry Harbour an Williamsfield			10. 10		xv.
Dublin, New .	I NOVA SCOTIA (A IHELICA, POLIT)	. P. G. W. M.	44 17 N.	64 25 W	XIV.
Dumfries	London District (Canada, Upper)	P. G.	45 9 N.	72 50 w	
Dunham	Montreal District (Canada, Lower) .	W. M.			
Dwight	Arkansas Territory (United States).	. A. M.	35 17 N		
Dysal's Kraal .	Africa, South	. L. M.	33 20 s.	22 20 K	XII.
Deat Court (Mon	- Demerara (Guyana, British)	. L. M.	6 30 N	. 58 10 w	XIX.
rose)			45 24 N	. 71 23 v	xiv.
Enton	. Three Rivers District (Canada, Lowe	r) P G. W. M			
Ebenezer	Neutral Ground (Africa, Southern). Vere Parish, Jamaica	B. M.	17 43 N	- 77 20 v	v. XVIII.
Ebony Chapel . Echota, New .		A. M.	34 20 N	. 85 10 v	
Eimeo Island .	Society Islands (Pacific Ocean, South) . I. M.	17 35 s		
Eleanors, St	Daines Edward's is (America North	1 . F. G.	46 33 N 25 10 N		v. xvII.
Eleuthera Island	Bahama Islands (West Indies)	. W. M.			
Elim	. Swellendam (Africa, South)	. U. B.	34 40 s		
Elizabeth, P. of S	t. Jamaica	P. G.	18 0 5	78 0 1	a. sviii.
Q Cantions		W. N	44 32 1	75 45	w. Xiv.
Elizabeth Tow Brockville, a	n, Augusta District (Canada, Upper) .	11.0			
Brockville, a Gananoque.		-1 51.5	18 5 3	78 35	w. XVIII.
Elstow Green .	. Westmoreland, Jamaica	. н. м	10 9 3	10.00	W. Availe
	THE RESIDENCE OF THE PARTY OF T	-	-	THE PERSON NAMED IN	

Station.	Country.	Society.	Latitude,	Longitude.	No. o Map.
Emmaus, English Buzar Ennis Enon. Erie, Fort Erris, Bareny of Exsequibo Exsequibo	St. John's Island (West Indies)	U. B. B. M. W. M. U. B. P. G. W. M. I. M. P. G. H. M.	C ' 18 10 N. 25 10 N. 52 53 N. 33 30 s. 42 52 N. 54 10 N. 11 30 N. 6 0 N. 23 30 N.	64 50 w. 88 20 E. 9 0 w. 26 25 E. 79 2 w. 8 20 w. 77 42 E. 58 40 w. 75 40 w.	XVII. V. III. XII. XIV. III. VI. XIX. XXVII.
E.					
Fanone, Otaheite Fairfield, New Fairfield Fairfield Fairfield Fakus Place Falmouth Falmouth	Georgian Islands (Pacific Ocean, South) Western District (Canada, Upper). Arkansas Territory (United States). St. Elizabeth, Jumaica. Amaponda (Africa, Southern) Trelawney, Jamaica Trelawney, Jamaica	L. M. U. B. A. M. U. B. W. M. W. M.	17 50 s. 42 35 n. 35 45 n. 17 55 n. 30 48 s. 18 29 n. 18 29 n.	149 22 w. 82 0 w. 91 30 w. 77 50 w. 29 25 E. 77 55 w. 77 55 w.	X. XIV. XVIII XVIII XVIIII XVIIII
Sub-stations, Refuge, Watdensia, Camberwell. Estates Visited, Golden Grove, Garadu.					
Palmouth Fermoy	Nova Scotia (America, North) Ireland Friendly Islands (Pacific Ocean, South)	P. G. W. M. L. M.	45 3 N. 52 8 N. 16 30 s.	64 6 w. 8 17 w. 178 50 g.	XV.
Fingoes First Hill Fletcher's Grove Fontency Fort of Illinois Fort Island, (Union	Amakosa (Africa, Southern). Trelawney, Jamaica Hanover, Jamaica France Arkansas Territory (United States). Guyana, British.	W. M. W. M. L. M. B. M. E. M. A. M.	32 15 s, 18 29 n, 18 13 n, 46 30 n, 35 45 n, 6 30 n,	27 30 B. 77 44 W. 78 35 W. 0 50 W. 94 45 W. 58 35 W.	XII. XVIII XVIII XVI. XVI.
Chapel.) Fortune Bay Four Paths	Newfoundland ,	P. G. L. M.	47 30 N. 18 0 N.	55 40 w. 77 32 w.	XV.
Foulahs , Fourah Bay	Senegal River (Africa, West Coast) Sierra Leone (Africa, West Coast)	B. M. W. M. C. M. P. G. C. H.	16 0 n. 8 30 n. 46 31 n, 20 30 s.	12 0 K. 13 12 W. 70 54 W. 59 0 E.	XI. XI. XIV.
(Port Louis.) Frank Town Fraserpett & Courg Country.	Bathurst (Canada, Upper)	P. G. W. M.	45 15 N. 12 5 N.	75 50 w. 76 0 E.	XIV.
Fraustadt	Prussia Sierra Leone (Africa, West Const) Greenland (America, North) Brunswick, New (America, North).	J. S. C. M. U. B. W. M.	51 45 N. 8 31 N. 60 0 N. 45 56 N.	16 45 E. 13 14 w. 44 45 w. 66 45 w.	II. XI. XIII. XV.
Friedensberg Friedensfeld Friedensthal Fuller's Field	St. Croix Island (West Indies) St. Croix Island (West Indies) St. Croix Island (West Indies) Westmoreland, Jamaica	U. G. U. B. U. B. U. B. B. M.	18 0 m, 17 46 m. 17 47 m. 18 9 m.	64 55 w. 65 0 w. 64 50 w. 78 35 w.	XVII. XVII. XVIII
G.				7867 (88	
Gage Town	Brunswick, New (America, North)	P. G. W. M. C. K.	45 45 N.	66 20.w. 80 17 E.	VII.
Falle	Gore (Canada, Upper).	W. M. G. C. S.	43 55 N.	81 0 w.	XIV.
Galway	St. John, Jamaica Amakosa (Africa, Southern) Gaspé District (Canada, Lower) Swellendam (Africa, Southern)	W. M. B. M. W. M. P. G. U. B.	53 20 N. 18 1 N. 32 40 s. 48 45 N. 34 0 s.	9 0 w. 77 6 w. 28 0 s. 64 30 w. 19 30 s.	XVIII.
Genadendal, or Grace Vale. George, Port of St. George, St	Jamaica	L. M. P. G. C. IC.	18 15 N. 13 0 N.	77 40 w. 61 45 w.	XVII.
George's, St	Brunswick, New (America, North) Demerara (British Guyana)	P. G. W. M. U. B.	45 35 N. 6 40 N.	65 40 w. 58 10 w.	XV.
Ghooty	India, South	L. M. L. M. W. M. Ca E.	15 10 m. 36 10 m. 36 10 m.	77 40 E. 5 20 w. 5 20 w.	VI.

- 4	Mark 20 ee 2 mas 5	WITHOUGH STREET	-	Service And Service	No. of
Station.	Country.	Society.	Latitude.	Longitude.	Map.
		3-3-4	0 /	0 '	
	u.t.1 -1/America North)	G C. S.	46 35 N.	63 20 w.	XV.
Glasgow, New	Prince Edward's Island (America, North)	C. M.	8 28 N.	13 13 w.	XI.
Gloucester	Sierra Leone (Africa, West Coast) London District (Canada, Upper)	W. M.	43 39 N.	81 39 w.	XIV.
Goderich	Mysore (India, South).	W.M.	13 6 N.	80 20 E.	VI.
Goobee	Youin North.	C. M.	26 50 N.	83 10 E.	V.
Gornekpoor	Assam (India, North) Graaff Reynet (Africa, Southern)	B. M.	26 11 N.	91 49 E. 25 5 E.	XII.
Gowliattee	Greaff Reynet (Africa, Southern)	L. M.	32 35 s. 17 3 N.	61 54 w.	XVII.
GraaffReynetTown Grace Bay	Antigua Island (West Indies)	U. B.	17 4 N.	61 57 w.	XVII.
Gracehill	Grant Reyne (Alband (West Indies) Antigua Island (West Indies) Albany (Africa, Southern)	U. B.	17 3 N. 17 4 N. 33 15 s.	26 25 E.	XII.
Graham's Town .	Albany (Africa, Southern)	W. M.	100		
California E. Como I. 2		C. K.			
		В. М.	4/0	nt 00	gyn.
	West Indies	P. G.	19 30 N.	81 30 w.	ZVII-
Grand Caymanes -	At 826 Titules 1	W. M.	47 0 N.	55 52 w.	xv.
Grand Bank	Newfoundland	W. M.	45 45 N.	67 30 w.	XIV.
Grand Lake	Dannenick New (America, North)	P. G. W. M.	44 50 N.	66 45 w.	XV.
Grand Manaan .	Brunswick, New (America, North)	P. G.	-		
		W. M.	45 30 N.	76 30 w.	XIV.
Grand River and	Canada, Upper	100000		05 DE	NEVE .
Braniford.	Nova Scotia (America, North)	P. G.	44 55 N.	65 35 W.	XV.
Granville	Midland District (Canada, Upper)	W.M.	44 5 N.	76 20 w.	XVIII.
Grape Island	Jamaica	W.M.	18 5 N. 47 35 N.	76 20 w. 76 50 w. 52 45 w.	XV.
Grateful Hill Grave, Point de .	Newfoundland	P.G.	47 00 184	02 40 W.	
Gravel Louring .		C. K. W. M.	1		1
	(10) Codlam)	W. M.	32 28 8.	27 55 в.	XII.
Great Kei River .	Amakosa (Africa, Southern)	B. M.	18 19 N.	78 40 w.	XVIII.
Green Island	Hanover, Jamaica		49 37 N.	53 35 W.	XV.
Greens Pond	Newfoundland	B. M.	18 25 N.	78 5 w. 61 50 w.	XVIII.
Greenwich Hill .	Mark Indian	W. M.	12 10 N. 47 30 N.	69 50 w.	XIV.
Grenada Island	Carbon District (Canada Lower) .	P. O.		150 17 w.	X.
Grenville Griffin's Town (Ei-	Society Islands (Pacific Ocean, South)	L. M.	17 30 s.	100 1) 11.	
meo Island).		77.00	43 9 N.	79 28 w.	XIV.
Grimsby	Ningara (Canada, Upper)	P. G. W. M.		The second second	
		L. M.	28 48 s.	24 0 E.	XII.
Griqua Town	Griquas (Africa, Southern)	U. B.	33 30 s.	18 25 E.	XII.
Groene Kloof, or	Cape, The (Africa, Southern)		VW . FO	HA 155	XVIII.
Green Glen,	St. David, Jamalea	E. M.	17 58 N. 43 33 N.	76 25 w. 80 20 w.	
Guaya	Gore (Canada, Upper)	. W. M.	40 00 N.	50 20 W	1 (2000)
Guelph		P. G.	18 41 N.	78 29 w.	XVIII.
Gurney's Mount	Hanever, Jamaica . North	. B. M. W. M.	45 20 N.	61 36 w.	XV.
Gnysborough .	Nova Scotia (America, North)	P. G.		1	00000000
		B. M.	18 12 N.	77 0 w	XVIII.
Guy's Hill	St. Thomas in the Vale, Jamaica.				
and the latest and th			44 37 N.	63 40 w	. v.v.
EK.	Nova Scotia (America, North)	. W. M.	44 0/ N	00 40 W	
Halifax	Trota Decime	P. G.			
		C. K.	43 52 N	77 2 1	v. KIV.
Hallowell and	Midland District (Canada, Upper)	W. M.			
Belleville.		J. S.	53 30 N	10 12 E	. 17.
Hamburg	. Hanover	A. B.			xiv.
	Toronto District (Canada, Upper) .	. W. M.	***	0.69	XIV.
Hamilton and		10000	45 35 N	66 20 v	v. Xv.
Stoney Creek.	Brunswick, New (America, North) .	. P. G.	45 25 N		
Hampstend Hampton	Brunswick, New (America, North) . Brunswick, New (America, North) .	P. O. B. M.	7 3 N	. 80 3 E	. VII.
Hangwella		. B. M.	33 40 s.	25 50 E	
Hankey	Near Algoa Bay (Africa, South). Georgian Islands (Pacific Ocean, Sout	h) L. M.	17 38 s.		v. X.
Hankey City (Ot	deorgian Islands (Facilic Ocean, Son	100	000	07 10	XIII
heite.)	CLOU Conthorn)	L. M.	27 8 s	25 10 E	N.H.
Hankey's Forti	1- Decimand Consequence		48 12 1	53 20 1	v. xv.
Hants Harbour	. Newfoundland	. W. M.	100 00 0		V. X.
Hapaie Islands	Toura Islands (Pacific Ocean, South)	W. M.	100 100 1		w. Xv.
Harbour Grace.	. Newfoundland	P. G.			- Contract
2 2		. W. M	25 30 3	Total Ave.	W. XVII.
Harbour Island	Bahama Islands (West Indies)	K. M.	49 00 1		w. XVI.
Hargicourt	· Aisne, France Missouri, St. (United States)	A. M.	80 90 1		
Harmony		W. N	15 0	A	
Hastings	. Montreal District (Canada, Lower) .	P. O.	10 20		w. x.
Hatley . Owl	. Montreal District (Canada, Bones, Norty- Sandwich Islands (Pacific Ocean, North	th) A. M			
hee Island.		A. M.	33 30		
Haweis	. Alabama (United States)			149 36	W. X.
Haweis Town (O	deorgian Islands (Pacific Ocean, Son				-
heite).	The state of the s	-	- Il Anna		

	Country.	Society.	Latitude.	Longitude.	No.
			0 /	0 ,	-
lawkesbury, Lower	Australia	W. M.	2449		VIII
Iayes Savanua .	Vere, Jamaica	B. M.	17 40 N.	77 20 w. 73 0 w. 72 40 w.	XVI
layti Islands	West Indies	A. M.	19 0 N.	73 0 w.	ZVI
Laytien Cape	St. Domingo Island (West Indies) Labrador (America, North)	W. M.	19 30 n.	72 40 w.	XVI
lebron	Labrador (America, North)	U. B. U. B.	58 12 N.	63 30 w.	XIII
Iemel en Aarde .	Swellendam (Africa, South)	L. M.	34 20 s. 17 47 s.	19 15 R. 150 25 W.	XII.
Iidia (Otaheite) . Iigh Tower	Abduma (United States)	A. M.	17 47 s. 33 10 N.	150 25 w. 86 0 w.	X.
lilo (Owhyhee) .	Alabama (United States)	A. M.	19 15 N.	154 30 w.	X.
linchinbrook and	Montreal District (Canada, Lower)	W. M.	45 0 N.	74 15 w.	XIV.
Russelton.		P. G.	700	7 - 40 113	
Iobart Town	Van Diemen's Land	W. M.	42 55 s.	147 27 m.	VIII
	EAL WALLEY FOR THE PARTY OF THE	С. К.	-		10000
lokiango	Eaheino Muwe Island (New Zealand) . America, North	W. M. B. M.	35 15 s. 15 20 N.	173 5 E. 85 30 W	IX.
	Sandwich Islands (Pacific Ocean, North)	A. M.			XVII
Ionotula Island . Ioobly	India, South	Basle M.	22 10 N. 15 36 N.	159 30 w.	Z.
	India, North	S. M.	23 0 N.	75 10 E. 88 35 E.	V.
loogly	Somerset (Africa, Southern)	W. M.	32 40 s.	88 35 E. 25 20 E.	EII.
lopedale	Labrador (America, North)	И. В.	55 30 N.	59 54 w.	XIII.
Iopefield	Labrador (America, North)	A. M.	37 0 N.	95 30 w.	XVI.
lorton	Nova Scotia (America, North)	W. M.	37 0 N. 45 5 N.	64 10 w.	XV.
		P. G.		167	2 11
loward	London District (Canada, Upper)	W. M.			XIV.
lowrah	India, North	В. М.	24 3 N.	87 50 E.	V-
to the first of the second	0.4. 11. 1.70.10.0	P. G.			
luaheine, (Fare Harbour.)	Society Islands (Pacific Ocean, South) .	L. M.	14 0 s.	148 0 w.	x.
Inthornto 2	Destroin	TR	51 45 10	11 00 -	-
Iulberstadt	Prussia . Ottawa County (Canada, Lower)	J. S. P. G.	51 45 N. 45 30 N.	11 20 m. 75 38 w.	II.
Iunter's River.		W. M.	32 30 s.	75 38 w. 151 30 E.	VIII.
funtley	Bathurst (Canada, Upper)	P. G.	45 20 N.	76 0 w.	EIV.
lurnee	India, South	S. M.	17 25 N.	76 0 w. 73 12 E.	VI.
			17 40 11.	10 10 1.	
I.				1 1 1 1 1 1	
nowraelow	Prussia	J. S.	53 0 N.	18 0 к.	II.
reland	British Isles.	W.M.	53 0 N.	8 0 w.	II.
reland, New	Quebec District (Canada, Lower)	W.M.	46 10 N.	71 21 w.	XIV.
rwin Hill	St. James, Jamaica	U. B.	18 30 N.	78 15 w.	XVII
sere (Department)	France	R. M.	45 20 N.	5 30 E.	H.
sland Cove	Newfoundland	W. M.	48 7 N.	53 25 w.	EV.
sle of Tanti and	Bay of Quinte (Canada, Upper)	W. M.	7.57	1000	XIV.
Waterloo.					
3.					
	Carolina	TUZ NA	0.00	20 11	
affnapatam		W. M.	9 37 N.	80 11 E.	VII.
	West Indies 69 Stations	B. M.	9 37 N. 18 0 N.	80 11 E. 77 30 W.	
affnapatam amaica • • • • • • • • • • • • • • • • • • •	West Indies 69 Stations	B. M. C. M. W. M.	9 37 N. 18 0 N.		
affinapatam amaica o Stations. Appleton,	West Indies 69 Stations 23	B, M. C, M. W. M. L. M.	9 37 N. 18 0 N.		
affitapatam amaica · o · · Stations. Appleton. Knockalya.	West Indies	B. M. C. M. W. M. L. M. T. O. U. D.	9 37 N. 18 0 N.		
affinapatam amaica · o Stations. Appleton. Appleton. Birnam Wood.	West Indies	B. M. C. M. W. M. L. M. P. D. U. B. B. M.	18 0 N.	77 30 w.	XVII
affnapatam amaica o Stations. Appleton. Knockalya, Birnam Wood. ericho	West Indies	B. M. C. M. W. M. L. M. T. O. C. D. B. M. H. M.	18 0 N.	77 30 w.	KVII
affinapatam amaica - o Stations. Appleton. Knockalya. Birnam Wood. ericho	West Indies	B. M. C. M. W. M. L. M. P. O. U. D. B. M. H. M. J. S.	18 10 N. 31 45 N.	77 4 w. 35 13 s.	XVII
affnapatam amaica o Stations. Appleton. Knockalva. Birnam Wood. ericho ericho erisalem	West Indies	B. M. C. M. W. M. L. M. P. G. U. B. B. M. H. M. J. S. S. M.	18 10 N. 31 45 N. 22 50 N.	77 4 w. 35 13 s. 89 0 g.	XVII
affnapatam amaica o Stations, Appleton, Knockalva, Birnam Wood, ericho erusalem essore, or Moorley	West Indies	B. M. C. M. W. M. L. M. P. O. U. D. B. M. H. M. J. S.	18 10 N. 31 45 N.	77 4 w. 35 13 s.	XVII
affinapatam amaica o Stations, Appleton, Knockalva, Birnam Wood, ericho erusalem essore, or Moorley essore. Sub-station, Bhursapoor.	West Indies	B. M. C. M. W. M. L. M. P. G. U. B. B. M. H. M. J. S. S. M.	18 10 N. 31 45 N. 22 50 N.	77 4 w. 35 13 s. 89 0 g.	XVIII
affuapatam amaica o Stations, Appleton, Knockalva, Birnam Wood, ericho erusalem erusalem erusalem erusalem Ssore, or Moorley Ssore, Sub-station, Blursapoor,	West Indies	B. M. C. M. W. M. L. M. P. G. U. B. B. M. H. M. J. S. S. M.	18 10 N. 31 45 N. 22 50 N. 22 50 N.	77 4 w. 35 13 k. 89 0 k. 89 0 k.	XVIII
affuapatam amaica - Stations, Appleton, Knockalva, Birnam Wood, ericho - erusalem - erusalem - erusalem - Ssore, or Moorley essore - Sub-station, Bhursapoor, phn's, St.	West Indies	B, M. G, M. W. M. L. M. P. O. B. M. B. M. J. S. S. M. B. M.	18 10 N. 31 45 N. 22 50 N. 22 50 N.	77 4 w. 35 13 k. 89 0 k. 89 0 k.	XVII
affuapatam amaica - Stations, Appleton, Knockalva, Birnam Wood, ericho - erusalem - erusalem - erusalem - Ssore, or Moorley essore - Sub-station, Bhursapoor, phn's, St.	West Indies	B, M. C, M. W. M. L. M. Tr. G. U. G. B, M. J. S. S. M. B. M. W. M. P. G. C. R.	18 10 N. 31 45 N. 22 50 N. 22 50 N.	77 4 w. 35 13 k. 89 0 E. 89 0 E. 65 55 w.	XVIII
affuapatam amaica - Stations, Appleton, Knockalva, Birnam Wood, ericho - erusalem - erusalem - erusalem - Ssore, or Moorley essore - Sub-station, Bhursapoor, phn's, St.	West Indies	B, M. G, M. W, M. L, M. P, G. U, D. B, M. H, M, J, S, S, M. B, M, W, M, P, G. C, R. W, M.	18 10 n. 18 10 n. 31 45 n. 92 50 n. 22 50 n.	77 4 w. 35 13 k. 89 0 E. 89 0 E. 65 55 w.	XVIII
affuapatam amaica a Stations, Appleton, Knockaiva, Blirnam Wood, ericho erusalem erusalem erusalem essore, or Moorley essore Sub-station, Blursapoor, ohn's, St.	West Indies	B. M. C. M. W. M. L. M. T. G. U. B. B. M. J. S. S. M. B. M. W. M. P. G. C. R. W. M.	18 10 n. 18 10 n. 31 45 n. 92 50 n. 22 50 n. 45 18 n. 51 0 n.	77 4 w. 35 13 κ. 35 0 κ. 89 0 κ. 89 0 κ. 65 55 w. 57 25 w.	XVIII
affinapatam amaica o Stations. Appleton. Knockaiva. Birnam Wood. ericho erusalem essore, or Mooricy essore Sub-station. Bhursapoor, ohn's, St.	West Indies	B. M. O. M. W. M. L. M. Tr. O. U. B. B. M. J. S. S. M. B. M. W. M. P. G. C. R. W. M. P. G. W. M.	18 10 n. 18 10 n. 31 45 n. 92 50 n. 22 50 n. 45 18 n. 51 0 n.	77 4 w. 35 13 k. 89 0 E. 89 0 E. 65 55 w. 57 25 w.	XVIII
affnapatam amaica - Statlora, Appleton, Knockalva, Blirnam Wood, ericho ericho ericho ericho erisore, or Moorley essore, or Moorley essore, Sub-atation, Blursapoor, ohn's, St.	West Indies	B, M. C, M. C, M. L, M.	18 0 N. 18 10 N. 31 45 N. 32 50 N. 22 50 N. 45 18 N. 51 0 N.	77 4 w. 35 13 k. 89 0 k. 89 0 k. 65 55 w. 57 25 w. 53 42 w. 61 55 w.	XVIII
affuapatam amaica - Stations, Appleton, Appleton, Knockalva, Birnam Wood, ericho erusalem - erusalem - erusalem - Ssore, or Moorley essore, Sub-station, Bhursapoor, Juhn's, St.	West Indies	B. M. O. M. W. M. L. M. Tr. O. U. B. B. M. J. S. S. M. B. M. W. M. P. G. C. R. W. M. P. G. W. M.	18 10 n. 18 10 n. 31 45 n. 92 50 n. 22 50 n. 45 18 n. 51 0 n.	77 4 w. 35 13 k. 89 0 E. 89 0 E. 65 55 w. 57 25 w.	XVIII
affnapatam amaica - Stations, Appleton, Knockalva, Birnam Wood, ericho - erusalem essore, or Moorley essore, or Moorley essore, or Moorley essore, ohn's, St ohn's, St	West Indies	B, M. C, M. C, M. L, M.	18 0 N. 18 10 N. 31 45 N. 32 50 N. 22 50 N. 45 18 N. 51 0 N.	77 4 w. 35 13 k. 89 0 k. 89 0 k. 65 55 w. 57 25 w. 53 42 w. 61 55 w.	XVIII
affnapatam amaica	West Indies	B, M, C, M, C, M,	18 0 N. 18 10 N. 31 45 N. 32 50 N. 22 50 N. 45 18 N. 51 0 N. 47 40 N. 17 9 N. 44 45 N.	77 4 w. 35 13 r. 39 0 g. 89 0 g. 89 0 g. 65 55 w. 57 25 w. 61 55 w. 75 25 w.	XVIII XVIII XV. XV. XV. XV. XV.
affnapatam amaica	West Indies	B, M. C, M. C, M. L, M.	18 0 N. 18 10 N. 31 45 N. 32 50 N. 22 50 N. 45 18 N. 51 0 N.	77 4 w. 35 13 k. 89 0 k. 89 0 k. 65 55 w. 57 25 w. 53 42 w. 61 55 w.	XVIII
affinapatam amaica	West Indies	B, M, W, M, P, G, B, M, W, M, P, G, B, M, W, M, P, G, W, M, W, M, U, M, W, M, U, M, P, G, W, M, P, G, W, M, P, G,	18 0 N. 18 10 N. 31 45 N. 32 50 N. 22 50 N. 45 18 N. 51 0 N. 47 40 N. 17 9 N. 44 45 N.	77 4 w. 35 13 k. 89 0 k. 89 0 k. 89 0 k. 65 55 w. 67 25 w. 61 55 w. 75 25 w. 154 0 w. 154 30 w.	XVIII KVIII IV. V. XV. XV. XV. XV. XV.
affinapatam amaica	West Indies	B, M, C, M, C, M,	18 0 N. 18 10 N. 31 45 N. 32 50 N. 22 50 N. 45 18 N. 51 0 N. 47 40 N. 17 9 N. 44 45 N.	77 4 w. 35 13 k. 89 0 k. 89 0 k. 89 0 k. 65 55 w. 67 25 w. 61 55 w. 75 25 w. 154 0 w. 154 30 w.	XVIII XVIII XV. V. XV. XV. XV. XV
affnapatam amaica	West Indies	B. M. (c. M. (w.	18 0 N. 18 10 N. 31 45 N. 22 50 N. 22 50 N. 45 18 N. 47 40 N. 17 9 N. 44 45 N. 18 0 N. 16 30 N.	77 4 w. 35 13 k. 89 0 k. 89 0 k. 89 0 k. 65 55 w. 67 25 w. 61 55 w. 75 25 w. 154 0 w. 154 30 w.	XVIII KVIII IV. V. XV. XV. XV. XV. XV.
affnapatam amaica . Stations. Appleton. Knockalva. Birnam Wood. ericho . erischo . erischo . Sub-station. Bhursapoor. ohn's, St. awaloa (Owhy-hee). ail Para aitaia . aitaia . aitaia .	West Indies	B, M, W, M, P, G, B, M, M, M, P, G, B, M, B, M, B, M, W, M, P, G, C, R, W, M, P, G, C, R, W, M, P, G, W, M, P, G, W, M,	18 0 N. 18 10 N. 31 45 N. 22 50 N. 22 50 N. 45 18 N. 47 40 N. 17 9 N. 44 45 N. 18 0 N. 16 30 N. 36 45 s.	77 4 w. 35 13 k. 89 0 k. 89 0 k. 89 0 k. 65 55 w. 67 25 w. 61 55 w. 75 25 w. 154 0 w. 154 30 w.	XVIII XVIII IV. V. XV. XV. XV. XV
affnapatam amaica	West Indies	B. M. (G. M. W. M. F. O. D. B. B. M. F. O. B. B. B. M. W. M. F. G. C. R. W. M. P. G. C. R. W. M. P. G. A. M. C. M. C. M. C. M.	18 0 N. 18 10 N. 31 45 N. 22 50 N. 22 50 N. 45 18 N. 51 0 N. 47 40 N. 17 9 N. 44 45 N. 18 0 N. 16 30 N. 36 45 S. 36 0 S.	77 4 w. 35 13 κ. 89 0 κ. 89 0 κ. 65 55 w. 65 55 w. 65 55 w. 61 55 w. 75 25 w. 154 0 w. 154 30 w. 174 25 κ.	XVIII KUIII V. V. XV. XV. XV. XV. XV. XV
affnapatam amaica . Stations. Appleton. Knockalva. Birnam Wood. ericho . erusalem . essore, or Mooricy essore . Sub-station. Bhursapoor, ohn's, St. ohn's, St. ohn's, St. ohn's, St. danwaloa (Owhy-hee) ai Para aitaia .	West Indies	B. M. G. M. V. M. V. M. V. O. B. B. M. J. S. W. M. W. M. W. M. J. S. W. M. W. M. P. G. W. M. A. M. W. M. A. M. W. M. C. M. W. M.	18 0 N. 18 10 N. 31 45 N. 22 50 N. 22 50 N. 45 18 N. 47 40 N. 17 9 N. 44 45 N. 18 0 N. 16 30 N. 36 45 S. 35 0 S. 21 0 N. 7 19 N.	77 4 w. 35 13 k. 89 0 g. 89 0 g. 89 0 g. 65 55 w. 57 25 w. 61 55 w. 75 25 w. 154 30 w. 174 25 g. 173 5 g. 173 5 g. 173 0 w. 174 25 g. 175 0 w.	XVIII XVIII XVIII XV. XV. XV. XV.
affiapatam amaica . Stations. Appleton. Knockalva. Birnam Wood. ericho ericho ericho ericho ericho ericho ericho ericho sessore, or Moorley essore Sub-atation. Bhursapoor, ohn's, St. ohn's, St. ohn's, St. ohn's, St. ohn's, St. ohnstown St. anawaloa (Owhyhee) aithai aithaia	West Indies	B, M. W. M. P. O. B. Bl. M. M. P. O. B. Bl. M. M. B. M. W. M. J. S. M. B. M. W. M. P. G. C. K. P. G. W. M. P. G. W. M. P. G. M. M. C. M. C. M.	18 0 N. 18 10 N. 31 45 N. 22 50 N. 22 50 N. 45 18 N. 51 0 N. 47 40 N. 47 40 N. 48 0 N. 18 0 N. 16 30 N. 36 45 s. 35 0 s. 21 0 N. 7 19 N. 37 5 s.	77 4 w. 35 13 k. 36 13 k. 89 0 k. 89 0 k. 89 0 k. 65 55 w. 57 25 w. 53 42 w. 61 55 w. 75 25 w. 454 0 w. 174 25 k. 173 5 k. 175 30 k.	XVIII XVIII XVIII XV. XV. XV. XV.
affnapatam amaica	West Indies	B. M. G. M. V. M. V. M. V. O. B. B. M. J. S. W. M. W. M. W. M. J. S. W. M. W. M. P. G. W. M. A. M. W. M. A. M. W. M. C. M. W. M.	18 0 N. 18 10 N. 31 45 N. 22 50 N. 22 50 N. 45 18 N. 47 40 N. 17 9 N. 44 45 N. 18 0 N. 16 30 N. 36 45 S. 35 0 S. 21 0 N. 7 19 N.	77 4 w. 35 13 k. 89 0 k. 89 0 k. 89 0 k. 65 55 w. 67 25 w. 61 55 w. 75 25 w. 154 30 w. 174 25 k. 173 5 k. 157 0 w. 80 46 k.	XVIII KVIII IV. V. XV. XV. XV. XV. XV.

I	NDEX TO WYLD'S MISSIC				No. of
Station.	Country.	Society.	Latitude.	Longitude.	Map.
		-	0 1	0 '	
and the same of th	Sandwich Islands (Pacific Ocean, North)	A. M.	23 30 N.	161 40 w.	x.
Kauai Island	New Zealand	W. M.	37 30 s.	175 5 E.	IX.
Kawia	Amakosa (Africa, Southern)	L. M.	32 35 s.	28 15 E.	XIL.
Kenmare	Ireland	W. M.	51 58 N.	9 42 W.	III.
Keri Keri	Eaheino Muwe Island (New Zealand) .	C. M.	35 20 s.	173 55 E. 18 25 E.	XII.
Khamiesberg	Clanwilliam (Africa, South)	W. M.	29 50 s.		II.
Kharas	Circassia	I., M.	43 0 N.	45 0 E.	
		S. M. B. M.	24 10 N.	88 50 E.	v.
Khari	India, North.	L. M.	54 0 N.	115 0 E.	iv.
Khodon	Russia in Asia	L. M.	22 30 N.	88 35 E.	V.
Kidderpore (Cal-	India, North	*********	TO 30 000	2000	
cutta)	Ireland	W. M.	52 42 N.	7 20 w. 8 30 w.	III.
Kilkenny	Ireland	W. M.	52 55 N.		III.
Killarney	Ireland	W. M.	52 10 N.	9 38 w.	III.
	Ireland	W. M.	52 44 N.	9 36 w.	XIV.
Kilrush	Home District (Canada, Upper)	G. C. S.	44 0 N.	79 20 w.	XIV.
King	Bay of Quinte (Canada, Upper)	W. M.	44 15 N.	76 25 w.	The same
Alingaron		P. G.	10 0	76 45 w.	XVIII.
Kingston	Jamaica	W.M.	18 0 N.	76 40 W.	XVIII.
Kingston (East)	Jamaica	L. M.	17 56 N.	76 40 w.	or texts
There's de and		71. 34	18 0 N.	76 45 w.	XVIII.
Kingston, Hanover	Kingston Parish, Jamaica	в. м.	18 0 N.	70 40 W.	
Street					
Sub-station.				1	
Yallahs.		В. М.	18 0 N.	76 45 w.	XVIII.
Kingston, Queen	Kingston Parish, Jamaica	De Bite	10. 0 11.	10 20 111	
Street (East)					-
Sub-station.					
Port Royal,	THE THE PARTY OF T	W. M.	13 7 N.	61 7 w.	XVII.
Kingston	St. Vincent Island (West Indies)	J. S.	13 7 N. 51 15 N.	20 45 E.	11.
Kielce	Poland	C. M.	23 30 N.	88 50 K.	V.
Kisnagur (or Kish-	India, North				100
naghur)	Clare Lann (Africa West Coast)	C. M.	8 35 N.	13 12 w.	XI.
Kissi	Sierra Leone (Africa, West Coast) Clanwilliam (Africa, Southern)	W. M.	32 20 s.	18 50 E.	XII.
Klip Fm	St. Catherine, Jamaica	B. M.	17 55 N.	77 0 w.	XVIII.
Kitson Dale	Namaqualand (Africa, Southern)	In M	29 10 s.	17 30 E.	XII.
Komaggas	Prussia	J. S.	54 45 N.	20 30 E.	11.
Konigsberg	Ceylon	W.M.	7 30 N.	80 28 E.	VII.
Kornegal	Namaqualand (Africa, Southern)	W. M.	28 28 s.	16 20 K.	
Kruman, or New		L. M.	27 15 s.	24 10 E.	XII.
Lattakoo			00 10 45	77 0 -	v.
Kurnaul	India, North	C. M.	29 40 N.	77 O R.	1.0
				19 ,	1
		5 1 1 m	1 ×	1	
Tr.			-	1 1	
The state of the s	o total (Ganada Lawar)	P.G.	49 5 N.	65 0 w.	xv
L'Ance au Beaufil:	Gaspé District (Canada, Lower)	A. M.	20 10 N.	155 50 w.	X.
Lahainua	Sandwich Islands (Pacific Ocean, North)	W. M.	16 30 s.	178 50 E.	X.
Lakemba Fidjee Is	Friendly Islands (Pacific Ocean, South) Canada, Upper	W. M.	1	444	XVI.
Lake Superior	Canada, Opper	W. M.	49 15 N.	2 30 w.	п.
La Manche	France Lake Superior (United States)	A. M.	46 47 N.	91 0 w.	XVI.
La Pointe	Montreal District (Canada, Lower).	P. G.	45 25 N.	73 50 w. 24 36 E.	XIV.
La Prairie	Bechuanas (Africa, Southern)	L. M.	26 57 s.		XII.
Lattakoo	Van Diemen's Land	W. M.	41 30 s.	147 15 E.	VIII,
Launceston	Antigua Island (West Indies)	U. B.	17 6 N.	61 52 w.	XVII.
	Ireland	W. M.		07 10	111.
Lecale Lecch Lake	North West Territory (United States) .	A. M.	47 28 N.		XVI.
Leeds	Johnstown (Canada, Lower)	P. G.	44 30 N.	76 5 W.	XIV.
Leguan Island	Essentibo River (Guyana, British) .	I. M.	6 50 N.	58 20 w.	-
Leicester	Sierra Leone (Africa, West Coast) .	C. M.	8 27 N.		
Les Hautes	France, South	W. M.	44 40 N.	6 30 E.	II.
and Vaunage		ALC 20	54 55 N.	7 44 w.	III.
Letterkenny .	. Ireland	W. M.	6 30 N		
Liberia	Coast of Guinea (Africa)	A. B.	0 30 N	10 0 11	
	1 164 1 27 21	E. U. B.	62 24 N	46 30 w	XIII.
Lichtenace	. Greenland (America, North)		63 18 N		
Lichtenfels	Greenland (America, North)	. U. B. W. M.	50 15 N		II.
Lille	France.	W. M.	99 88 85		XIV.
Linguish and Bur	y Canada, Lover	. J. S.	51 41 N	. 8 28 E.	11.
Lippstadt	. Westphalia	E. M.	39 0 N	9 15 w	
Lisbon	. Portugal . (America North)	W. M.	44 10 N		. xv.
Liverpool	Nova Scotia (America, North)	P. G.		and the same	
and Mills Villag	Montreal District (Canada, Upper) .	. G. C. S.	45 0 N	. 74 5 w	XIV.
Lochiel	Van Diemen's Land.	. W. M.	***		VIII.
Longford	Berbice (America, South)	. I. M.	6 10 N	. 57 45 w	. XIX.
Lonsdale	· Beroice (America)				1
		The second second	THE RESERVE AND ADDRESS OF THE PERSON NAMED IN		

ö

INDEX TO WYLD'S MISSIONARY ATLAS.						CHARGON A
	Station.	Country.	Society.	Latitude,	Longitude.	No. of Map.
	London	London District (Canada, Upper)	P. G.	0 / 42 50 N.	0 ' 80 45 w.	XIV.
	Long Bay Lovedale	St. Thomas in the East, Jamaica Amakosa (Africa, Southern)	W. M. B. M. G. M. W. M.	19 13 n. 32 50 s.	76 10 w. 26 50 e.	XVIII.
	Lucan	Australia	J. S. W. M. B. M.	51 0 n. 53 22 n. 18 20 n.	22 15 E. 6 23 W.	VIII. III.
	Lucea and GreenId. Sub stations, Fletcher's Grove, Gurney's Mount.	Hanover, Jamaica	B. M.	18 20 N.	78 53 w.	XVIII.
	Lucea Lucky Valley	Hanover, Jamaica	W, M. B. M.	18 20 N. 18 5 N.	77 3 w.	XVIII.
	Lunenburg	India, North	B. M. W. M. P. G.	23 50 N. 44 22 N.		v. xv.
	Lyons	France	E. M.	45 34 N.	5 0 к.	11.
	Macarthy Island . Mackinan	Gambia River (Africa, West Coast) Michigan Territory (United States)	W. M.	13 30 N. 45 45 N.	16 30 w. 84 45 w.	XI.
	Macquarie Harbour Madras	Van Diemen's Land	W. M. C. M.	42 15 s. 13 6 n.	145 20 E. 80 20 E.	VIII.
			L. M. W. M. C. K.			
		Manager In (Paris Company Court)	A. M. P. G. L. M.	10 30 s.	139 0 w.	х.
	Magdalena Island . Magdeburg Magherafelt	Marquesas Is. (Pacific Ocean, South) . Prussia	J. S. W. M.	52 0 N. 54 45 N.	11 45 B. 6 27 w.	II.
	Mahaica	Asia Minor	J. S. C. M. L. M.	38 45 N. 15 20 N.	27 15 E. 58 15 w.	II.
	Maiaviti Island .	Georgian Islands (Pacific Ocean, South)	W. M. L. M.	16 30 s.	148 15 w.	x.
	Ajrima and Utu (Stations). Malacca	Malaya	L. M.	2 13 N.	102 15 E.	IV.
	Mal Bay	Quebec District (Canada, Lower)	P. G. W. M. C. M.	47 33 n. 52 10 n. 35 50 n.	70 10 w. 8 43 w. 14 10 E.	XIV.
			W.M. A.M.	Line Duri	159 30 w.	
	Manaia, or Mangeea Manargoody Manchester.	Hervey's Islands (Pacific Ocean, South). India, South	L. M. W. M. P. G.	19 0 s. 10 40 n. 45 25 n.	159 30 w. 79 29 e. 61 30 w.	VI.
	Manchioneal Har- bour	St. Thomas in the East, Jamaica	B. M.	18 8 N. 17 55 N.	76 6 w.	XVIII
	Mandeville	New Zealand	W. M. W. M.	35 15 s. 45 40 m.	173 15 E. 83 0 W.	IX.
	Manona Island Mantatees	Navigator's Islands (Pacific Ocean, South) Caffraria (Africa, Southern)	L. M. W. M. C. M.	12 0 s. 28 30 s. 36 30 s.	171 50 w. 29 0 E. 174 30 E.	x.
	Manukau	New Zealand New Zealand Bathurst, (Canada, Upper)	C. M. P. G.	36 15 s. 45 26 n.	174 37 z. 75 35 w.	IX. XIV.
	Margaret's Bay, St. Maroon Town	Nova Scotia (America, North)	P. G. B. M.	44 30 N. 18 22 N.	64 0 w. 78 0 w.	XV.
	Martin's, St Mary, St	Seilly Islands Gambia River, (Africa, West Coast) Seilly Islands	C. K. W. M. C. K.	49 58 N. 13 10 N. 49 50 N.	6 17 w. 16 0 w. 6 18 w.	III.
	Mary, Parish of St. 2 Stations. Maskinoge Lake	Jamaica	P. G.	18 25 N.	77 0 w.	XIV.
	Matamata	New Zealand	C M.	37 45 s. 19 0 s.	175 40 E. 148 0 W.	IX.
	Matilda and Rideau	Ceylon ,	B. M. P. G. W. M.	8 57 N. 45 0 N.	80 45 E. 74 45 W.	VII.
	Matura	Ceylon Brunswick, New (America, North)	W. M. P. G.	5 57 N. 45 57 N.	80 40 E. 66 15 W.	VII.
	Mannee	Sandwich Islands, (Pacific Ocean, North) Ohio, Ottawa Tribe (United States). Society Islands (Pacific Ocean, South).	A. M. A. M. L. M.	19 40 N. 41 30 N. 16 0 s.	157 0 w. 83 45 w. 150 0 w.	XVI XVI
	Mautii, or Parry	Hervey's Islands (Pacific Ocean, South)	L. M.	21 30 s.	159 0 w.	X.
	Mayaveram Mayew	India, South	C. M.	11 10 m. 33 30 m.	79 40 E. 88 45 W.	VI.
	AND DESCRIPTION OF ADDRESS OF	THE RESERVE OF THE PERSON NAMED IN COLUMN TWO IS NOT THE OWNER, THE PERSON NAMED IN COLUMN TWO IS NOT THE OWNER.	THE PERSON	THE PERSON NAMED IN COLUMN	Assessment of the latest of th	-

Melbourne and Kingsey Melbourne and Kingsey Melnatiam India, South W. M. Mergui	1 W. 0 W. 9 E. 0 E. 0 E. 0 E. 5 W. 0 E. 5 W. 0 E. 5 W. 0 E. 5 W. 0 W. 0 W. 0 W. 0 W. 0 W. 0 E. 0 W. 0 W	XV. XIV. VI. IV. XV. V. V. XV. V. XX. III. XX. XIV. XVIII. XVIII. XVIII. XVIII.
and Kingsey. Melnatiam Mergui Mergui Mergonish Nova Scotia (America, North) Metz Merut India, North France India, North Brunswick, New (America, North) Miramichi Brunswick, New (America, North) Mirapoor India, North C. M. Mitiaro Hervey's Islands I. M. Molokai Moate India, North Canada, Upper Sandwich Islands (Pacific Ocean, North) W. M. St. Am's (Jamaica) Monghyr India, North Brunswick, New (America, North) Mississippi (United States) Sub-stations Shetvations S	0 w. 9 E. 10	XIV. VI. EV. XV. V. XV. V. X. III. X. X. X. XVIII. X. XVIII. V.
Mergui	0 E. 5 W. 0 E. 0 E. 5 W. 0 E. 0 W. 8 W. 0 W	IV. XV. V. III. V. XV. X. III. X. XV. Y. X. III. X. XVIII. V. XVIII. VI. XVIII. III.
Merut	0 E. 0 E. 0 E. 5 W. 0 E. 0 W. 5 W. 0 W. 5 W. 0 W. 5 W. 0 E. 0 W. 0 W	v, tt. v. xv. v. x. ttt. x. xx. xviit. xviit. xviit. xviit. xviit. xviit.
Metz	0 E. 5 W. 0 E. 0 W. 8 W. 0 W. 5 W. 0 E. 0 W. 0 E.	v. xv. v. x. uii. x. xiv. xviii. v. xviii. v. xviii. v. xviii. ii.
Miramichi	0 w. 8 w. 0 w. 5 w. 0 e. 0 w.	X. III. X. XIV. XVIII. V. XVII. III.
Mitiaro Hervey's Islands I. M. S 15 s. 161 I Monate Sandwich Islands (Pacific Ocean, North) A. M. Sandwich Islands (Pacific	0 w. 8 w. 0 w. 5 w. 0 E. 0 w.	X. III. X. XIV. XVIII. V. XVI.
Moate	8 W. 0 W. 5 W. 0 E. 0 W.	III, X. XIV. XVIII. V. XVI. II.
Mona and Brock Canada, Upper W. M. 18 15 N. 77 1 Monghyr India, North. B. M. 25 19 N. 86 4 Monroe Mississippi (United States) A. M. 33 15 N. 91 Montego Bay Sub-stations. Shortwood, Monart Geo. Monart Ge	5 w. 0 e. 0 w. 0 e.	XIV. XVIII. V. XVI. II.
Monghyr India, North B. M. 25 19 N. 36 4	0 E. 0 W. 0 E.	v. xvi.
Monroe Mississippi (United States) . A. M. 33 15 N. Monson Cartes States	0 E.	II.
Montego Bay St. James's, Jamaica B. M. 18 25 N. 78 2 Sub-stations. Shortwood. Mount Carey. Bethel Hill. Estates Visited. Montpeller. Catherine Hall.	2 w.	
Shortwood, Mount Carey. Bethel Bill. Estrics Visited, Montpeller. Catherine Hall.		
Estates Visited. Montpelier. Catherine Hall.		
Catherine Hall. Spring Garden.		
E-Melle	100	112
Montego Bay Jamaica	32 w. 5 w.	XVIII.
Montreal Montreal District (Canada, Lower) W. M. 45 35 N. 73 3	0 w.	XIV.
	20 E.	VI.
	15 w.	v. xviii.
Moreton Bay New South Wales (Australia) C. M.		viii.
Morley Amatembu (Africa, Southern) W. M. 31 38 s. 28 t. Mornwa Korle Ceylon W. M. 6 15 N. 80	50 E.	VII.
Mosquito Shore America, North	0 w.	XIII. &
Motito Bechuanas (Africa, Southern) F. P. M. 26 40 s. 26 Mountain District . Sierra Leone (Africa, West Coast) c. m. 8 24 n. 13	0 E. 13 W.	XII.
Mount Carey St. Lames Lamaica B. M. 18 16 N. 78	30 w.	XVIII.
Mount Charles . St. Andrew's, Jamaica B. M. 18 8 N. 76 Sub-stations.	52 w.	XVIII.
Brandon Hill. Scott's Hall,	10 к.	XII.
Mount Hermon , St. Thomas in the Vale, Jamaica B. M. 18 12 N. 77	2 w.	XIII.
Mount Taker Rayindoes Island (West Indies) U. B. 13 12 N. 59	37 w.	XVII.
Mount Ward St. James, Jamaica W. M. 18 20 N. /5	15 w. 50 w.	XVIII.
Muyray Bay of Quinte (Canada, Upper). , W. M.	30 w.	XIV.
G. C. S.	50 E.	VI.
W:		THE PERSON NAMED IN
Nain Labrador (America, North)	50 w. 35 E.	XIII.
Namey France	10 g.	II.
Napunee Johnstown (Canada, Upper)	55 E.	VI.
Nazareth Manchester Jamaica	50 ж.	XVIII.
1 1 1 1 1 1 1 1 1 1 1 1 1 1 1 1 1 1 1	57 E. 45 W.	VII.
Nellore Ceylon	11.0	VII.
Nelson Toronto District (Canada, Upper) w. m	45 w.	

Station.	Country.	Society.	Latitude.	Longlitude.	No. Maj
			0 '	0 '	
Newark	New Zealand	W. M.	37 10 s. 18 5 n.	174 55 E.	IX.
New Beaufort	Westmoreland, Jamaica	U. B.	18 5 N.	78 25 w.	XVIII
New Bethlehem .	St. Elizabeth, Jamaica	U. H.	17 55 N.	77 55 W.	xvn
New Carmel	Westmoreland, Jamaica	U. B.	18 0 N.	78 25 w. 77 55 w. 78 15 w.	XVII
New Eden	St. Elizabeth, Jamaica	U. B.	18 0 N.	77 55 w.	XVII
	Antigua Island, West Indies	U B.	17 6 N.	77 55 w. 61 47 w.	XVII
vewfield	Antigua Island, West Indies St. Elizabeth, Jamaica			78 10 w.	XVII
New Fulnec	St. Elizabeth, Jamaica.	U. B.	18 0 N.		
New Herrnhut	Greenland (America, North) St. Thomas's Island (West Indies)	U. B.	64 30 N.	50 30 w.	XIII
New Herrnhutt .	St. Thomas's Island (West Indies)	U. B.	19 0 N.	64 30 w.	XVII
Newmarket	Toronto District (Canada, Upper)	W. M.	***		XIV.
New Norfolk, Ross,	Van Diemen's Land	W. M.	42 50 s.	147 10 E.	VIII.
and Longford				Car or see	
Newport	Nova Scotia (America, North)	W. M.	45 9 N.	64 1 w.	XV.
Newtownlimavaddy	Ireland	W. M.	55 4 N.	6 53 w.	III.
Veyoor	India, South	L. M.	8 8 N.	77 22 E. 79 40 W.	VI.
This are a second	Niagara (Canada, Upper)	P. G.	42 50 N.	79 40 w.	XIV.
Viagara	Three Rivers District (Canada, Lower).	P. G.	46 5 N.	72 30 w.	XIV
Vicolet		U. B.	18 50 N.	65 25 w.	
Niesky Island	Virgin Island (West Indies)				XVII
Normandy	France	W. M.	49 0 N.		II,
Nurney	Albany (Africa, Southern)	W. M.	33 15 s.		XII.
Nurzapoor	India, North	D. B. M.	16 30 N.	81 35 E.	V.
and the second				0.00	
0.				24m 2	
Dahu Island	Sandwich Islands (Pacific Ocean, North)	A. M.	21 40 N.	158 0 w.	X.
Ocho Rios	St. Ann's, Jamaica	B. M.	18 28 N.	77 17 w.	XVII
deil Town	Montreal District (Canada, Lower)	W. M.	45 0 N.	73 12 w.	XIV.
Offenbach	Prussia	J. S.	52 15 N.	14 45 E.	II.
Djibwas Indians .		A. M.	46 30 N.	94 0 w.	XVI.
Jiowas Indians .	North West Territory (United States) . Labrador (America, North)	U. B.	57 39 N.	63 0 w.	XIII.
Okkak			17 50 N.	77 5	-
old Harbour	St. Dorothy, Jamaica	в. м.	17 51 N.	77 5 w.	XVII
mahas	Missouri Territory (United States)	A. M.	49 0 N.	96 30 w.	XVI.
)na	Russia in Asia	L. M.	53 0 N.	115 0 E.	IV.
Oodooville	Russia in Asia	A. M.	6 39 N.	80 33 E.	VII.
Dormiah	Persia	A. M.	37 15 N.	46 45 E.	EV.
)paro or Rapa	Austral Islands (Pacific Ocean, South) .	L. M.	29 0 s.	145 0 w.	X.
racabessa	St. Mary's, Jamaica	в. м.	18 30 N.	77 2 w.	XVII
oracaocoba	Dis management of the second	W. M.	10 00 311	300	27/1000
No.	Parameter 1	E. M.	47 55 N.	1 55 E.	ir.
rleans	France				
Ormeston	Montreal District (Canada, Lower)	G. C. S.	45 10 N.		XIV.
)rne	France	W. M.	48 30 N.	0 15 E.	H.
Sages Tribe	Missouri, St. (United States)	A. M.	37 0 N.	95 0 w.	ZVI.
)sgoode	Ottawa District (Canada, Upper) Ottawa, Eastern (Canada, Upper)	W. M.	1000	444	XIV.
)snabruck	Ottawa, Eastern (Canada, Upper)	P. G.	44 55 N.	75 10 w.	XIV.
)toes	Missouri Territory (United States)	A. M.	41 0 N.	96 30 W.	XVI.
Ottawa	Missouri Territory (United States) Ottawa District (Canada, Upper)	W. M.	100	0.00	XIV.
Out-station	Essequibo (Guyana, British)	L. M.	7 0 N.	58 30 w.	XIX
in state out	Basesfatto Conjunt, Britany	W. B.	1 1100		-
No Const	Louden District (Counds Thouse)	P. G.	43 0 N.	80 25 w.	-
Oxford	London District (Canada, Upper)		40 U R.	OU WE WY	XIV.
		W. M.			
P.	College College Contract		33 40 s.	18 55 E.	Carne
Paarl	Stellenbosch (Africa, Southern)	L. M.			XII.
Pacaltsdorp	George (Africa, Southern)	L. M.	34 3 s.	22 20 E.	XII.
Padang	Sumatra (East India Islands)	В. М.	2 0 s.	102 0 E.	T.
aibai	Enheino Muwe Island (New Zealand) .	C. M.	35 22 8,	174 5 E.	fx.
Palamanaur	India, South	L. M.	12 40 N.	174 5 E. 78 40 E.	VI.
Palmas, Clane	Coast of Guinea (Africa)	A. M.	4 30 N.	8 0 W.	XI.
anditeripo	Ceylon	A. M.	-		VII
Pantura	Ceylon	W. M.	6 43 N.	80 0 E.	VII.
apeilia, (Otaheite)	Georgian Islands (Pacific Ocean, South)	L. M.	17 48 s.	149 23 w.	
Paramaile	Surinam (America South)	U. H.		55 10 w.	X
Paramaribo	Surinam (America, South)				XIX.
Paris	France	W. M.	48 50 N.	1 45 E.	II.
		E. M.			
2 5 700 2 5	and the last of th	Λ, Β,	the residence	1000 1000	
Parker's Bay	Westmoreland, Jamaica	U. B.	17 56 N.	78 17 w.	XVII
Parramatta	New South Wales (Australia, Eastern).	W. M.	32 45 s.	160 15 E.	VIII
Parrsborough	Nova Scotia (America, North)	W. M.	45 28 N.	64 20 w.	XV.
4		P. G.			1
Passage Fort	St. Catherine, Jamaica	B. M.	17 57 N.	76 51 W.	XVE
	America, South		17 57 N. 52 0 s.	70 0 w.	STATE
Patagonia	India North	A. M.			XIX.
Patna	India, North	G. M.	25 35 N.	85 20 E.	V.
and the second	AND DESCRIPTION OF THE PARTY OF	B. M.	THE WE	123 1	
Paulghaut Paumotu Islands	India, South	L. M.	10 35 N.	77 5 s. 139 30 w.	VL
Paumotu Islands	, Pacific Ocean, South	L. M.	13 0 s.	139 30 w.	X
(Taaroa station.)		20			1
Pawnees	Missouri Territory (United States)	A. M.	44 15 N.	99 0 w.	XVI
	Ceylon	W. M.	9 47 N.	80 21 E.	1000000
e como a comita a	Ceylon	W. M.	9 47 N. 48 7 N. 29 0 s.	53 15 w.	VII.
Dalienn					
Pelican	Namaqualand (Africa, Southern)	L. M.	29 0 8.	19 8 к.	XIII

- 1	WDEK TO WYLD'S MISSIC	TA SYRE I	ALL BIANC	-	-
Station.	Country.	Society.	Latitude.	Longitude.	No. of Map.
	Ottawa District (Canada, Upper)	W. M.	0 1	0 /	XIV.
Pembroke Peterboro' and Rice Lake	Newcastle District (Canada, Upper)	P. G. W. M.	44 17 N.	78 11 w.	xiv.
Petersburg, St Perth and Crosby .	Russia	L. M. P. G.	59 45 N. 45 0 N.	30 5 g. 76 0 w.	II.
Perth (Swan River)	Australia, Western	W. M. W. M. L. M.	31 45 s. 29 50 s.	115 50 E. 25 53 E.	VIII.
Philippolis Pictou	Nova Scotia (America, North)	P. G. G. C. S.	45 44 N.	62 50 w.	XV.
Plaatberg Poona	Koranas (Africa, Southern)	W. M. S. M.	28 4 s. 18 20 n. 13 2 n.	25 50 E. 74 0 E. 80 16 E.	VI.
Poort	India, South	L. M. W. M. W. M.	13 2 N. 31 19 s. 18 17 N.	80 16 E. 22 27 E. 76 20 W.	XII.
Port Antonio Port Arthur	Jamaica	W. M.	43 12 s.	148 0 E.	VIII.
Port au Plaat Port a Ferry	St. Domingo Island (West Indies)	W. M. W. M.	19 45 N. 54 25 N.	73 5 w. 5 30 w.	III.
Port au Prince	St. Domingo Island (West Indies)	W. M. A. M.	18 50 N.	72 10 w.	XVII.
Port Elizabeth	Uitenage (Africa, Southern)	L. M. C. K.	34 0 s.	25 40 E.	XII.
Port Frances Port Hope	Albany (Africa, Southern)	W. M. P. G.	33 36 s. 43 54 n.	26 45 E. 78 6 W. 76 57 W.	XII. XIV. XVIII.
Port Maria Sub-stations,	St. Mary's, Jamaica	в. м.	18 28 N.	76 57 w.	W. X. A. A.
Oracabessa. Bagnals Vale. Port Natal	Victoria (Africa, Southern)	W. M.	29 47 s.	30 55 E.	XII.
(Chakas Tribe)	New South Wales (Australia, Eastern).	C. M. W. M.	38 0 s.	145 0 E.	viii.
Port Philip Port Royal, near Kingston.	Port Royal Parish, Jamaica	в. м.	17 54 N.	76 47 w.	xvIII.
Portrush	Ireland	W. M. L. M.	55 8 N. 17 55 N.	6 38 w. 77 32 w.	III.
Porus	Clarendon, Jamaica Johnstown (Canada, Upper)	P. G.	44 43 N.	75 30 w.	xiv.
Prince William, . Providence Island (Nassau.)	Brunswick, New (America, North) Bahama Islands (West Indies)	P. G. B. M.	45 85 N. 25 10 N.	66 50 w. 77 20 w.	XVII-
Sub stations. Grant's Town. Good Hope Hill. Carmichael Village.	25 T ASS (1)				
The Baptist Mission- aries of Nassau and Grand Cay occusionally	(# E E 1 1 1				
Visit Caicos Island. Crooked Island. St. Salvador Island.					
Watlings Island. Yuma or Long Island. Exuma Islands.					
Eluthera Island. Andros Island, and Rugged Island.					
Providence Is. New	Bahama Islands (West Indies)	W. M. L. M.	25 10 N. 13 35 N.	77 20 W. 80 20 E.	XVII.
Pulicat	India, South	L. M.	6 0 N.	99 35 E.	IV.
Puriri Putawatamies	Eaheino Muwe Island (New Zealand) . Michigan Territory (United States)	C. M. A. M.	37 10 s. 41 47 n.	175 30 E. 86 15 W.	IX. XVI.
Q.			40 00	m 0	YIV
Quebec	Quebec District (Canada, Lower)	W. M.	46 50 N.	71 8 w.	XIV.
Quilon	India, South	L. M.	8 55 N.	76 45 E.	VI.
Quinte, Bay of	Canada, Upper	W.M.	***	***	
Racheepooram Raiaeta, or Ulieta Island (Ulumaoro	India, South. Society Islands (Pacific Ocean, South)	L. M. L. M.	19 0 N. 18 0 s.	78 0 s. 149 0 w.	VI.
Station.) Raivaivai	Austral Islands (Pacific Ocean, South).	I M. G. C. S.	26 45 s. 45 4 N.	146 0 w. 76 11 w.	x. xiv.
Ramsay	Burman Empire	Λ. Β.	17 45 N.	96 0 E.	IV.
Rapa, or Oparo Rarotonga, or Gua- tangaua.		I., M.	29 0 s. 20 30 s.	145 0 w. 160 0 w.	X.
		-	1		

Station.	Country.	Society.	Latitude.	Longitude.	No. of
Rathm.elton	Ireland	W. M. P. G. C. M.	0 ' 55 0 N. 45 56 N. 33 30 N.	7 50 w. 73 38 w. 100 0 w.	iii. xiv. xiii. & xvi.
Refuge	Trelawny, Jamaica	B. M. C. M. B. M. W. M. W. M.	18 27 N. 8 27 N. 18 20 N. 16 30 s. 44 10 N.	77 50 w. 13 15 w. 78 5 w. 178 50 E. 78 0 w.	XVIII XI. XVIII X. XIV.
Richmond and Mississippi Rimatara Riber District River District Roby Town (Ota-	Midland District (Canada, Upper) Georgian Islands (Pacific Ocean, South) Trelawny, Jamaica Sierra Leone (Africa, West Coast) Demerara (Guyana, British) Georgian Islands (Pacific Ocean, South)	P G. W. M. L. M. B. M. C. M. P. G. L. M.	44 8 N. 22 45 s. 18 30 n. 8 25 n. 6 15 n. 17 54 s.	77 5 w. 152 20 w. 77 42 w. 13 7 w. 58 15 w. 149 18 w.	xiv. x. xviii. xi. xix. x.
heite.) Rock River Ross Ross Field, Fearn Chapel. Runaway Bay	St. Catherine, Jamaica	H. M. W. M. L. M.	17 50 N. 6 35 N. 18 30 N.	77 0 w. 57 40 w. 77 30 w.	XVIII. XIX.
	India, North Georgian Islands (Pacific Ocean, South). Montreal District (Canada, Upper).	L. M. W. M. P. G.	25 40 n. 22 45 s. 45 0 n.	89 30 E. 149 0 w. 74 15 w.	x. xiv.
Sackville	Nova Scotia (America, North) India, North	P. G. B. M. W. M. B. M.	44 50 n. 25 44 n. 43 50 n. 18 31 n.	63 40 w. 88 30 e. 80 40 w. 77 27 w.	XV. v. XIV. XVIII
Coultart's Grove. St. Ann's Salem Salem Salter's Hill and Bethtephil.	Jamaica	W. M. L. M. W. M. W. M. B. M.	18 31 N. 11 48 N. 33 30 s. 18 24 N.	77 27 w. 78 6 E. 26 27 E. 78 10 w.	XVIII VI. XII. XVIII
Sub-stations, Greenwich Hill. Maroon Town. Retirement, Estates Visited. Glasgow, Windsor Lodge, Paisley, Moor Park, Leyden. Gullsborough.					
Samarang	Island of Java (East India Islands) Navigator's Islands (Pacific Ocean, South) Scilly Islands, Western District (Canada, Upper) North West Territory, (United States) India, South Navigator's Islands (Pacific Ocean, South) Westmoreland, Jamaica	B. M. L. M. G. R. P. G. A. M. L. M. H. M.	6 0 s. 12 0 s. 49 53 n. 42 12 n. 47 25 n. 11 40 s. 13 0 s. 18 2 n.	112 0 E. 171 50 W. 6 30 W. 83 10 W. 94 8 W. 77 15 E. 171 0 W. 78 30 W.	I. X. III. XIV. XVI. VI. X. XVIII
Sub-stations, Fuller's Field. Mountain Side, Elstow Green. Estate Visited. New Providence. Savanna-la-Mar Sault de St. Marie .	Westmoreland, Jamaica	W.M.	18 2 n. 46 30 n.	78 30 w. 84 30 w.	XVIII
Scilly Isles Scott's Hall Seebpur Sub-stations, Bonstollah, Kharce, Luckyantipur, Dhankata.	British Isles	C. K. H. M. B M.	50 0 N. 18 13 N. 24 9 N.	6 15 w. 76 52 w. 88 2 E.	II. XVIII V.

Station.	Country.	Society.	Latitude.	Longi	ude.	No. of Map.
***************************************			0 1	0 ,	- Here	-
(*-1/	Russia in Asia	L. M.	51 0 N.	106	0 E.	IV.
Selinginsk	New York (United States)	A. M.	42 38 N.	77 1	5 w.	XVI.
Seneca	India North	B. M.	23 50 N.		8 E.	v.
Serampore	India, North	B. M.	25 38 N.		0 E.	v.
Sewry	Canada, Upper	W. M.	20 00 21	0.2	0 201	XIV.
Sahgeeng Sharon	Barbadoes Island (West Indies)	U. H.	13 10 N.	59 4	3 w.	XVII.
	Brunswick New (America North)	P. G.	45 10 N.		2 w.	XV.
Shediac Sheffield	Brunswick, New (America, North) Brunswick, New (America, North)	W. M.	45 45 N.		6 w.	XIV.
and Gage Town	Dradonicky From Carmericky From 1	110000				Marie Fr
Shefford	Montreal District (Canada, Lower)	W. M.	45 10 N.	72 3	0 w.	XIV.
interiord	The state of the s	P. G.		100	COLUMN TO STATE OF THE PARTY OF	
Shelburne	Nova Scotia (America, North)	P. G.	43 50 N.	65 5	5 w.	XV.
CHCIONING 1 1	The state of the s	G. C. S.				
Sherbrooke	Three Rivers District (Canada, Lower).	P. G.	45 20 N.	71 5	0 w.	XIV.
and Hatley		W. M.	- 53			
Shiloh	Tambookies (Africa, South)	U. B.	32 20 s.		0 E.	XII.
Ship Harbour	Cape Breton Island (America, North) .	W. M.	45 34 N.	61 1	0 w.	XV.
Shipton	Three Rivers District (Canada, Lower).	P. G.	45 48 N.		4 w.	MIV.
Shoosha	Russia in Europe	G. M.	39 58 N.	48	0 E.	TV
Shortwood	St. James, Jamaica	B. M.	18 13 N.		9 w.	XVIII.
Shortwood	St. Andrew, Jamaica	L. M.	18 0 N.		5 W.	XVIII.
Shubenacadie	Nova Scotia (America, North)	W.M.	44 43 N.	63 4	0 w.	XV.
Siberia	Russia in Asia	L. M.	and Million			IV.
Sioux Indians	Missouri Territory (United States)	A. M.	44 0 N.		0 w.	XVI.
Sidney	Midland District (Canada, Upper)	G. C. S.	44 8 N.	77 1	9 w.	XIV.
W-		W. M.	44 05	PO 1		-
Simeoe Lake, Cold	Canada, Upper	W.M.	44 25 N.	79 1	0 w.	mv.
Water and Barrie		CONTRACTOR OF THE PARTY OF THE	04 33 0	10 -	1	onu.
Simons Town	The Cape (Africa, Southern)	W. M.	34 11 5.	18 2	1 E.	MII.
		C. R.			200	
Singapore	Malaya	L. M.	1 15 N.	104 3	0 E.	IV.
		C. M.	100 100000	NH P		
Skaip	St. Elizabeth, Jamaica	U.B.	17 47 N. 7 2 N.		2 w.	XVIII.
Slave Island	Ceylon	B. M.	7 2 N.	79 5	4 E.	VII.
Sligo Ville	St. Catherine's, Jamaica	в. М.	17 57 N. 38 30 N.	111	0 w.	XVIII
Smyrna	Asia Minor	J. S.	38 30 N.	27 1	2 E.	11.
		C. M.	32 47 s.	ne n	7	
Somerset	Somerset (Africa, Southern)	w.M.	32 47 s. 17 53 N.		S E.	XII.
Spanish Town	St. Catherine's, Jamaica	B. M.	1/ 00 N.	76 5	8 w.	XVIII.
Sub-stations.						1. 10.
Passage Fort, Sligo Ville.		1				
Sturges Mount.						
Sturges Mount. Kitson Dale.				100		
Rock River.						
Estates Visited,						
Cumberland Pen, Dawkin's Pen.						
Ph. 1 (1) PH.		1000				XVIII.
Spanish Town Spencer's Gulf	St Cathorina lamaica	TEL THE	17 53 N.	76 5	R ver	
whence s cidit	St. Catherine, Jamaica	W. M.	17 53 N. 32 30 s.	76 5	8 W.	
Speinefield	Australia, South	C. K.	32 30 s.	76 5 137 3 65 3	U E.	VIII.
Springfield	Australia, South	C. E. P. G.	32 30 s. 45 55 n.	137 3 65 3	U E. 5 W.	VIII.
Springfield and Kingston	Australia, South	C. E. P. G. P. G.	32 30 s. 45 55 n. 45 30 n.	66	0 E. 5 W. 0 W.	VIII. XV. XV.
Springfield and Kingston Springfield	Australia, Sonth . Branswick, New (America, North) . Ditto . St. John's Jamaica	C. E. P. G. P. G. B. M.	32 30 s. 45 55 n.	66 77 1	U E. 5 W.	VIII.
Springfield and Kingston Springfield Stamford & Whitby	Australia, Sonth . Branswick, New (America, North) . Ditto . St. John's Jamaica	C. K. P. G. P. G. B. M. W. M.	32 30 s. 45 55 n. 45 30 n. 18 5 n.	66 77 1 72 4	0 E. 5 W. 0 W.	VIII. XV. XV.
Springfield and Kingston Springfield Stamford & Whitby Stanbridge	Australia, Sonth . Branswick, New (America, North) . Ditto . St. John's Jamaica	C. K. P. G. P. G. D. M. W. M. P. G.	32 30 s. 45 55 n. 45 30 n. 18 5 n. 45 10 n.	66 77 1 72 4	0 E. 5 W. 0 W. 0 W.	VIII. XV. XV. XVIII.
Springfield and Kingston Springfield Stamford & Whitby Stanbridge Stanstead	Australia, Sonth Branswick, New (America, North) Ditto St. John's, Jamaica Toronto District (Canada, Upper) Montreal District (Canada, Lower) Montreal District (Canada, Lower)	C. K. P. G. P. G. N. M. W. M. P. G. W. M.	32 30 s. 45 55 n. 45 30 n. 18 5 n.	66 77 1 72 4 72 17	0 E. 5 W. 0 W. 0 W.	VIII. XV. XV. XVIII.
Springfield and Kingston Springfield Stamford & Whitby Stanbridge	Anstralia, South . Branswick, New (America, North) . Ditto . St. John's, Jamaica . Toronto District (Canada, Upper) . Montreal District (Canada, Lower) . Montreal District (Canada, Lower) . Namaqualand (Africa, Southern)	C. K. P. G. P. G. N. M. W. M. P. G. W. M.	32 30 s. 45 55 n. 45 30 n. 18 5 n. 45 10 n. 45 2 n.	66 77 1 72 4 72 17	0 E. 5 W. 0 W. 0 W.	VIII. XV. XV. XVIII. XIV.
Springfield and Kingston Springfield Stamford & Whitby Stanbridge Stanstead	Anstralia, South Branswick, New (America, North) Ditto St. John's, Jamaica Toronto District (Canada, Upper) Montreal District (Canada, Lower) Nomereal District (Canada, Lower) Namaqualand (Africa, Southern)	C. K. P. G. P. G. N. M. W. M. P. G. W. M.	32 30 s. 45 55 n. 45 30 n. 18 5 n. 45 10 n. 45 2 n. 29 30 s.	66 77 1 72 4 72 17 18 5	0 E. 5 W. 0 W. 0 W. 0 W. 2 W. 6 E. 5 E.	XIII. XV. XV. XVIII. XIV. XIV.
Springfield and Kingston Springfield Stamford & Whitby Stambridge Stanstead Steinkoff, Stellenbosch	Anstralia, South Branswick, New (America, North) Ditto St. John's, Jamaica Toronto District (Canada, Upper) Montreal District (Canada, Lower) Montreal District (Canada, Lower) Namaqualand (Africa, Southern) Stellenbosch (Africa, Southern)	C. K. P. G. P. G. N. M. W. M. P. G. W. M. L. M. W. M.	32 30 s. 45 55 n. 45 30 n. 18 5 n. 45 10 n. 45 2 n. 29 30 s. 33 50 s.	66 77 1 72 4 72 17 18 5	0 E. 5 W. 0 W. 0 W. 0 W. 2 W. 6 E. 5 E.	XIII. XV. XV. XVIII. XIV. XIV.
Springfield and Kingston Springfield Stamford & Whitby Stanbridge Stanstead Steinkoff,	Anstralia, South . Branswick, New (America, North) . Ditto . St. John's, Jamaica . Toronto District (Canada, Upper) . Montreal District (Canada, Lower) . Montreal District (Canada, Lower) . Namaqualand (Africa, Southern)	C. K. P. G. P. G. N. M. W. M. P. G. W. M. L. M. W. M.	32 30 s. 45 55 n. 45 30 n. 18 5 n. 45 10 n. 45 2 n. 29 30 s.	66 77 1 72 4 72 17 18 5 67 1	0 F. 5 W. 0 W. 0 W. 2 W. 6 E. 5 E.	VIII. XV. XV. XVIII. XIV. XII. XII.
Springfield and Kingston Springfield Stamford & Whitby Stambridge Stanstead Steinkoff. Stellenbosch Stephens, St.	Anstralia, South . Branswick, New (America, North) . Ditto . St. John's, Jamaica . Toronto District (Canada, Upper) . Montreal District (Canada, Lower) . Montreal District (Canada, Lower) . Namaqualand (Africa, Southern) . Branswick, New (America, North) .	C. R. P. G. P. G. D. M. W. M. F. G. W. M. L. M. W. M. L. M.	32 30 s. 45 55 n. 45 30 n. 18 5 n. 45 10 n. 45 2 n. 29 30 s. 33 50 s.	66 77 1 72 4 72 17 18 5 67 1	0 E. 5 W. 0 W. 0 W. 0 W. 2 W. 6 E. 5 E.	VIII. XV. XV. XVIII. XIV. XIV. XIII. XIV.
Springfield and Kingston Springfield Stamford & Whitby Stambridge Stanstead Steinkoff, Stellenbosch	Anstralia, South . Branswick, New (America, North) . Ditto . St. John's, Jamaica . Toronto District (Canada, Upper) . Montreal District (Canada, Lower) . Montreal District (Canada, Lower) . Namaqualand (Africa, Southern) . Brunswick, New (America, North) .	C. K. P. G. P. G. P. G. N. M. W. M. F. G. W. M. L. M. W. M. L. M. P. G.	32 30 s. 45 55 n. 45 30 n. 18 5 n. 45 10 n. 45 2 n. 29 30 s. 33 50 s. 45 18 n.	66 77 1 72 4 72 17 18 5 67 1 77 4	0 E. 5 W. 0 W. 0 W. 0 W. 2 W. 6 E. 5 E. 0 W.	VIII. XV. XV. XVIII. XIV. XII. XII.
Springfield and Kingston Springfield Stamford & Whitby Stambridge Stamstead Steinkoff Stellenbosch Stephens, St. Stewart's Town	Anstralia, South Branswick, New (America, North) Ditto St. John's, Jamaica Toronto District (Canada, Upper) Montreal District (Canada, Lower) Montreal District (Canada, Lower) Namaqualand (Africa, Southern) Stelleubosch (Africa, Southern) Brunswick, New (America, North) Trelawney, Jamaica	C. K. P. G. P. G. P. G. W. M. P. G. W. M. L. M. W. M. L. M. W. M. L. M. W. M. L. M. W. M. W. M.	32 30 s. 45 55 n. 45 30 n. 18 5 n. 45 10 n. 45 2 n. 29 30 s. 33 50 s. 45 18 n. 18 22 n.	66 77 1 72 4 72 17 18 5 67 1	0 F. 5 W. 0 W. 0 W. 2 W. 6 E. 5 E.	VIII. XV. XV. XVIII. XIV. XII. XII. XIV.
Springfield and Kingston Springfield Stamford & Whitby Stambridge Stanstead Steinkoff, Stellenbosch Stephens, St. Stewart's Town Stockbridge Inds.	Anstralia, South . Branswick, New (America, North) . Ditto St. John's, Jamaica Toronto District (Canada, Upper) Montreal District (Canada, Lower) Montreal District (Canada, Lower) Montreal District (Canada, Lower) Namaqualand (Africa, Southern) Stellenbosch (Africa, Southern) Brunswick, New (America, North) Trelawney, Jamaica N. W. Territory (United States). Sweden	C. K. P. G. P. G. P. G. W. M. P. G. W. M. L. M. W. M. L. M. W. M. L. M. W. M. A. M.	32 30 s. 45 55 n. 45 30 n. 18 5 n. 45 10 n. 45 2 n. 29 30 s. 33 50 s. 45 18 n. 18 22 n.	66 77 1 72 4 72 17 18 5 67 1 77 4 88	0 E. 5 W. 0 W. 0 W. 2 W. 6 E. 5 E. 0 W. 3 W.	VIII. XV. XV. XVIII. XIV. XIV. XIII. XIV.
Springfield and Kingston Springfield Stamford & Whitby Stambridge Stantstead Steinkoff. Steilenbosch Stephens, St. Stewart's Town Stockbridge Inds. Stockbridge Inds.	Anstralia, South . Branswick, New (America, North) . Ditto St. John's, Jamaica Toronto District (Canada, Upper) Montreal District (Canada, Lower) Montreal District (Canada, Lower) Montreal District (Canada, Lower) Namaqualand (Africa, Southern) Stellenbosch (Africa, Southern) Brunswick, New (America, North) Trelawney, Jamaica N. W. Territory (United States). Sweden	C. K. P. G. P. G. P. G. W. M. P. G. W. M. L. M. W. M. L. M. W. M. L. M. W. M. L. M. W. M. W. M.	32 30 s. 45 55 n. 45 30 n. 18 5 n. 45 10 n. 45 2 n. 29 30 s. 33 50 s. 45 18 n. 18 22 n. 44 25 n.	66 77 1 72 4 72 17 18 5 67 1 77 4 88	0 E. 5 W. 0 W. 0 W. 2 W. 6 E. 5 E. 0 W.	VIII. XV. XV. XVIII. XIV. XIV. XIII. XIV. XIV
Springfield and Kingston Springfield Stamford & Whitby Stambridge Stantstead Steinkoff. Steilenbosch Stephens, St. Stewart's Town Stockbridge Inds. Stockbridge Inds.	Anstralia, South Branswick, New (America, North) Ditto St. John's, Jamaica Toronto District (Canada, Upper) Montreal District (Canada, Lower) Montreal District (Canada, Lower) Namaqualand (Africa, Southern) Stellenbosch (Africa, Southern) Brunswick, New (America, North) Trelawney, Jamaica N. W. Territory (United States) Sweden Toronto District (Canada, Upper)	C. K. P. G. P. G. M. W. M. F. G. W. M. L. M. W. M.	32 30 s. 45 55 n. 45 30 n. 18 5 n. 45 10 n. 45 2 n. 29 30 s. 33 50 s. 45 18 n. 18 92 n. 44 25 n. 59 15 n. 43 0 n. 18 6 n.	66 77 1 72 4 72 17 18 5 67 1 77 4 88	0 E. 5 W. 0 W. 0 W. 2 W. 5 E. 0 W. 3 W. 0 W. 6 W.	VIII. XV. XV. XVIII. XIV. XIV. XIII. XIV. XIV
Springfield and Kingston Springfield Stamford & Whitby Stanbridge Stanstead Steinkoff. Stellenbosch Stephens, St. Stewart's Town Stockbridge Inds. Stockholm Stoney Creek Stoney Creek	Anstralia, South Branswick, New (America, North) Ditto St. John's, Jamaica Toronto District (Canada, Upper) Montreal District (Canada, Lower) Montreal District (Canada, Lower) Namaqualand (Africa, Southern) Stellenbosch (Africa, Southern) Brunswick, New (America, North) Trelawney, Jamaica N. W. Territory (United States) Sweden Toronto District (Canada, Upper)	C. R. P. G. P. G. N. M. W. M. P. G. W. M. L. M. W. M. L. BI. W. M. P. G. B. M. W. M. A. AI. W. M.	32 30 s. 45 55 n. 45 30 n. 18 5 n. 45 10 n. 45 2 n. 29 30 s. 33 50 s. 45 18 n. 18 92 n. 44 25 n. 59 15 n. 43 0 n. 18 6 n.	66 77 1 72 4 72 17 18 5 67 1 77 4 88 23 79 2 76 4	0 E. 5 W. 0 W. 0 W. 6 E. 5 E. 0 W. 3 W. 0 W. 16 W. 16 W. 16 W. 16 W. 18 W. 18 W.	VIII. XV. XV. XVIII. XIV. XIV. XIII. XIV. XIV
Springfield and Kingston Springfield Stamford & Whitby Stambridge Stanstead Steinkoff Steilenbosch Stephens, St. Stewart's Town Stockbridge Inds. Stockbridge Inds. Stoney Creek Stoney Hill Stranorlar	Anstralia, South . Branswick, New (America, North) . Ditto . St. John's, Jamaica . Toronto District (Canada, Upper) . Montreal District (Canada, Lower) . Namaqualand (Africa, Southern) . Brunswick, New (America, North) . Trelawney, Jamaica . N. W. Territory (United States) . Sweden . Toronto District (Canada, Upper) . Jamaica . Ireland . France .	C. K. P. G. P. G. M. M. W. M. P. G. W. M. W. M. L. M. W. M. L. M. W. M.	32 30 s. 45 55 n. 45 30 n. 18 5 n. 46 10 n. 45 2 n. 45 29 30 s. 33 50 s. 45 18 n. 18 22 n. 44 25 n. 59 15 n. 43 0 n. 18 6 n. 54 50 n.	66 77 1 72 4 72 17 18 5 67 1 77 4 88 23 79 2 76 4 7 4	0 E. 5 W. 0 W. 0 W. 2 W. 6 E. 5 E. 0 W. 3 W. 0 W. 0 W. 0 W. 0 W. 0 W. 0 W. 0 W.	VIII. XV. XV. XVIII. XIV. XIV. XIV. XIV.
Springfield and Kingston Springfield Stamford & Whitby Stanbridge Stantstead Steinkoff. Stellenbosch Stephens, St. Stewart's Town Stockbridge Inds. Stockholm Stockholm Stockholm Stoney Hill Stranorlar Strasburgh	Anstralia, South . Branswick, New (America, North) . Ditto . St. John's, Jamaica . Toronto District (Canada, Upper) . Montreal District (Canada, Lower) . Namaqualand (Africa, Southern) . Brunswick, New (America, North) . Trelawney, Jamaica . N. W. Territory (United States) . Sweden . Toronto District (Canada, Upper) . Jamaica . Ireland . France .	C. K. P. G. P. G. M. W. M. P. G. W. M. L. M. L. M. W. M.	32 30 s. 45 55 n. 45 30 n. 18 5 n. 45 10 n. 45 2 n. 45 29 30 s. 33 50 s. 45 18 n. 18 22 n. 44 25 n. 45 15 n. 43 0 n. 18 60 n. 45 50 n. 47 56 n.	66 77 1 72 4 72 17 18 5 67 1 77 4 88 83 79 3 76 4 7 4	0 E. 5 W. 0 W. 0 W. 0 W. 2 W. 6 E. 5 E. 0 W. 3 W. 0 W. 8 W. 10 W.	VIII. XV. XVIII. XIV. XIV. XIV. XVIII. XVIII. II. II. IXVIII. IXVIII. IXVIII.
Springfield and Kingston Springfield Stamford & Whitby Stambridge Stantstead Steinkoff, Steillenbosch Stephens, St. Stewart's Town Stockbridge Inds.	Anstralia, South Branswick, New (America, North) Ditto St. John's, Jamaica Toronto District (Canada, Upper) Montreal District (Canada, Lower) Namaqualand (Africa, Southern) Stellenbosch (Africa, Southern) Brunswick, New (America, North) Trelawney, Jamaica N. W. Territory (United States) Sweden Toronto District (Canada, Upper) Jamaica Ireland France St. Catherine, Jamaica East India Isles	C. H. P. G. D. M. W. M. E. G. W. M. L. M. W. M. L. M. W. M. L. M. W. M. L. M. W. M. W. M. W. M. A. M. W. M. W. M. W. M. W. M.	32 30 s. 45 55 n. 45 30 n. 18 5 n. 45 10 n. 45 2 n. 45 2 n. 45 2 n. 45 2 n. 46 25 n. 47 25 n. 48 6 n. 48 6 n. 48 6 n. 49 0 n. 17 56 n.	66 77 1 72 4 72 1 77 18 5 67 1 77 4 88 23 79 2 76 4 7 4 8 7 4	0 E. 5 W. 0 W. 0 W. 2 W. 6 E. 5 E. 0 W. 3 W. 0 W. 8 W. 16 W. 18 W. 16 W. 17 W. 18 W.	VIII. XV. XV. XVIII. XIV. XIV. XIV. XIV.
Springfield and Kingston Springfield Stamford & Whitby Stanbridge Stantstead Steinkoff. Stellenbosch Stephens, St. Stewart's Town Stockbridge Inds. Stockholm Stockholm Stockholm Stoney Hill Stranorlar Strasburgh	Anstralia, Sonth . Branswick, New (America, North) . Ditto St. John's, Jamaica Toronto District (Canada, Upper) Montreal District (Canada, Lower) Montreal District (Canada, Lower) Namaqualand (Africa, Sonthern) Stellenbosch (Africa, Sonthern) Branswick, New (America, North) Trelawney, Jamaica N. W. Territory (United States). Sweden Toronto District (Canada, Upper) Jamaica Ireland France St. Catherine, Jamaica East India Isles India, North	C. H. P. G. P. G. M. W. M. P. G. W. M. L. M. M. W. M. L. M. W. M. L. M. W. M. L. M. W. M. L. M. W. M.	32 30 s. 45 55 n. 45 30 n. 18 5 n. 45 10 n. 45 2 n. 29 30 s. 33 50 s. 45 18 n. 18 92 n. 44 25 n. 59 15 n. 43 0 n. 44 50 n. 45 60 n. 47 56 n. 0 0 - 21 15 n.	66 77 1 72 4 72 17 18 5 67 1 77 4 88 23 79 2 76 4 7 4 8 76 5	0 E. 5 W. 0 W. 0 W. 2 W. 5 E. 0 W. 3 W. 0 W. 3 W. 0 W. 0 W. 0 E. 10 W. 10 W. 1	VIII. XV. XV. XVIII. XIV. XIV. XIV. XVIII. II.
Springfield and Kingston Springfield Stamford & Whitby Stambridge Stantstead Steinkoff. Stellenbosch Stephens, St. Stewart's Town Stockbridge Inds. Stockholm Stoney Greek Stoney Hill Stranorlar Strasburgh Sturges Monnt Sumatra.	Anstralia, South . Branswick, New (America, North) . Ditto St. John's, Jamaica Toronto District (Canada, Upper) Montreal District (Canada, Lower) Montreal District (Canada, Lower) Montreal District (Canada, Lower) Montreal District (Canada, Lower) Montreal District (Canada, North) Stellenbosch (Africa, Southern) Branswick, New (America, North) Trelawney, Jamaica N. W. Territory (United States) Sweden Toronto District (Canada, Upper) Jamaica Ireland France St. Catherine, Jamaica	C. H. P. G. D. M. W. M. F. G. W. M. J. M. W. M. W. M. W. M. W. M. J. S. B. M. J. S. B. M.	32 30 s. 45 55 n. 45 30 n. 18 5 n. 45 10 n. 45 2 n. 45 2 n. 45 2 n. 45 2 n. 46 25 n. 47 25 n. 48 6 n. 48 6 n. 48 6 n. 49 0 n. 17 56 n.	66 77 1 72 4 72 17 18 5 67 1 77 4 88 23 79 4 76 4 77 4	0 E. 5 W. 0 W. 0 W. 2 W. 6 E. 5 E. 0 W. 3 W. 0 W. 8 W. 16 W. 18 W. 16 W. 17 W. 18 W.	VIII. XV. XV. XVIII. XIV. XIV. XIV. XIV.
Springfield and Kingston Springfield Stamford & Whitby Stanbridge Stanbridge Steinkoff. Stellenbosch Stephens, St. Stewart's Town Stockbridge Inds. Stockholm Stoney Creek Stoney Hill Stranordar Strasburgh Stanges Mount Sungatra.	Anstralia, Sonth . Branswick, New (America, North) . Ditto St. John's, Jamaica Toronto District (Canada, Upper) Montreal District (Canada, Lower) Namaqualand (Africa, Southern) Stellenbosch (Africa, Southern) Brunswick, New (America, North) Trelawney, Jamaica N. W. Territory (United States) Sweden Toronto District (Canada, Upper) Jamaica Ireland France St. Catherine, Jamaica Last India Isles India, North Brunswick, New (America, North)	C. H. P. G. D. M. W. M. Y. G. W. M. L. M. W. M. J. B. W. M. W. M. J. B. W. M. L. M. L. M. L. M.	32 30 s. 45 55 n. 45 30 n. 18 5 n. 46 10 n. 45 2 n. 29 30 s. 33 50 s. 45 18 n. 18 22 n. 44 25 n. 59 15 n. 43 0 n. 18 6 n. 18 6 n. 17 56 n. 0 0 - 21 15 n. 45 50 n.	66 77 1 72 4 72 17 18 5 67 1 77 4 88 23 79 3 76 4 7 4 7 4 8 6 7 1 100 73 1 64 4	00 E. 55 W. 60 W. 66 E. 55 E. 60 W. 66 W.	VIII. XV. XV. XVIII. XIV. XIV. XVIII. XVIII. XVIII. III. III. III. IV. XV.
Springfield and Kingston Springfield Stamford & Whitby Stanbridge Stanstead Steinkoff. Stellenbosch Stephens, St. Stewart's Town Stockbridge Inds. Stockholm Stockholm Stockholm Store Creek Stoney Creek Stoney Hill Stranorlar Strasburgh Sturges Mount Sunatra. Sunsex Vale	Anstralia, Sonth . Branswick, New (America, North) . Ditto St. John's, Jamaica Toronto District (Canada, Upper) Montreal District (Canada, Lower) Namaqualand (Africa, Southern) Stellenbosch (Africa, Southern) Brunswick, New (America, North) Trelawney, Jamaica N. W. Territory (United States) Sweden Toronto District (Canada, Upper) Jamaica Ireland France St. Catherine, Jamaica Last India Isles India, North Brunswick, New (America, North)	G. R. P. G. D. M. W. M. P. G. W. M. L. M. W. M. L. M. W. M. M. W. M.	32 30 s. 45 55 n. 45 30 n. 18 5 n. 45 10 n. 45 2 n. 29 30 s. 33 50 s. 45 18 n. 18 92 n. 44 25 n. 59 15 n. 43 0 n. 44 50 n. 45 60 n. 47 56 n. 0 0 - 21 15 n.	66 77 1 72 4 72 17 18 5 67 1 77 4 88 23 79 2 76 4 7 4 8 76 5	0 E. 5 W. 0 W. 0 W. 2 W. 5 E. 0 W. 3 W. 0 W. 3 W. 0 W. 0 W. 0 E. 10 W. 10 W. 1	VIII. XV. XV. XVIII. XIV. XIV. XIV. XIV. XVIII. II.
Springfield and Kingston Springfield Stamford & Whitby Stanbridge Stanstead Steinkoff. Stellenbosch Stephens, St. Stewart's Town Stockbridge Inds. Stockbridge Inds. Stockbridge Inds. Stock Hill Stranorlar Strasburgh Strasburgh Stanges Mount Sungata.	Anstralia, Sonth. Branswick, New (America, North) Ditto St. John's, Jamaica Toronto District (Canada, Upper) Montreal District (Canada, Lower) Namaqualand (Africa, Southern) Stellenbosch (Africa, Southern) Brunswick, New (America, North) Trelawney, Jamaica N. W. Territory (United States). Sweden Toronto District (Canada, Upper) Jamaica Ireland France St. Catherine, Jamaica East India, North Brunswick, New (America, North) Cape Breton Island (America, North)	C. B. P. G. D. M. W. M. P. G. W. M. L. M. W. M. L. M. W. W. W. M. W. W. W. M. W.	32 30 s. 45 55 n. 45 30 n. 18 5 n. 45 10 n. 45 2 n. 29 30 s. 33 50 s. 45 18 n. 18 22 n. 44 25 n. 59 15 n. 43 0 n. 18 6 n. 54 50 n. 17 56 n. 49 0 n. 17 56 n. 49 15 n. 45 50 n.	66 77 1 72 4 72 17 18 5 67 1 77 4 88 23 79 2 76 4 7 1 100 73 1 64	00 E. 55 W. 66 E. 67 W. 67 W. 68 W. 68 W. 69 W. 68 W. 69 W.	VIII. XV. XVIII. XIV. XIV. XIV. XIV. XVIII. XVIII. II. II. II. II. II. II. II. II. II
Springfield and Kingston Springfield Stamford & Whitby Stanbridge Stanstead Steinkoff. Stellenbosch Stephens, St. Stewart's Town Stockholm Stockholm Stoney Creek Stoney Hill Stranorlar Strasburgh Stangs Mount Sumatra Sursat Sursex Vale Sydney Sydney Sydney	Anstralia, Sonth . Branswick, New (America, North) . Ditto St. John's, Jamaica Toronto District (Canada, Upper) Montreal District (Canada, Lower) Namaqualand (Africa, Southern) Stellenbosch (Africa, Southern) Brunswick, New (America, North) Trelawney, Jamaica N. W. Territory (United States) Sweden Toronto District (Canada, Upper) Jamaica Ireland France St. Catherine, Jamaica Last India Isles India, North Brunswick, New (America, North)	C. H. P. G. D. M. W. M. P. G. W. M. L. M. W. M. L. M. W. M. J. El. W. M. W. W. W. M. W. W. W. M. W. W. W. M. W.	32 30 s. 45 55 n. 45 30 n. 18 5 n. 46 10 n. 45 2 n. 29 30 s. 33 50 s. 45 18 n. 18 22 n. 44 25 n. 59 15 n. 43 0 n. 18 6 n. 18 6 n. 17 56 n. 0 0 - 21 15 n. 45 50 n.	66 77 1 72 4 72 17 18 5 67 1 77 4 88 23 79 2 76 4 7 1 100 73 1 64	00 E. 55 W. 60 W. 66 E. 55 E. 60 W. 66 W.	VIII. XV. XV. XVIII. XIV. XIV. XVIII. XVIII. III. II.
Springfield and Kingston Springfield Stamford & Whitby Stambridge Stantstead Steinkoff. Stellenbosch Stephens, St. Stewart's Town Stockbridge Inds. Stockbridge Inds. Stockcholm Stoney Creek Stoney Hill Stranorlar Strasburgh Sturges Mount Sunatra. Surat. Sunsex Vale Sydney Sydney T	Anstralia, South . Branswick, New (America, North) . Ditto St. John's, Jamaica Toronto District (Canada, Upper) Montreal District (Canada, Lower) Montreal District (Canada, Lower) Namaqualand (Africa, Southern) Stellenbosch (Africa, Southern) Brunswick, New (America, North) Trelawney, Jamaica N. W. Territory (United States) Sweden Toronto District (Canada, Upper) Jamaica Ireland France St. Catherine, Jamaica East India Isles India, North Brunswick, New (America, North) Cape Breton Island (America, North) New South Wales (Australia, Eastern)	G. R. P. G. D. M. W. M. P. G. W. M. P. G. W. M.	32 30 s. 45 55 n. 45 30 n. 18 5 n. 45 10 n. 45 2 n. 29 30 s. 33 50 s. 45 18 n. 18 22 n. 44 25 n. 59 15 n. 18 6 n. 18 6 n. 17 56 n. 0 0 - 21 15 n. 45 50 n. 45 50 n. 46 9 n. 34 0 s.	66 77 1 72 4 72 17 18 5 67 1 77 4 88 23 79 8 76 4 100 73 1 64 6 60	00 E	VIII. XV. XVIII. XIV. XIV. XIV. XIV. XVIII. XVIII. II. II. II. II. II. II. II. II. II
Springfield and Kingston Springfield Stamford & Whitby Stanbridge Stanbridge Stanbridge Steinkoff. Stellenbosch Stephens, St. Stewart's Town Stockbridge Inds. Stockbridge Inds. Stockholm Stoney Creek Stoney Creek Stoney Hill Stranorkar Strasburgh Strags Mount Sunatra Surata Surata Surata Sydney Sydney	Anstralia, Sonth. Branswick, New (America, North) Ditto St. John's, Jamaica Toronto District (Canada, Upper) Montreal District (Canada, Lower) Namaqualand (Africa, Southern) Stellenbosch (Africa, Southern) Brunswick, New (America, North) Trelawney, Jamaica N. W. Territory (United States). Sweden Toronto District (Canada, Upper) Jamaica Ireland France St. Catherine, Jamaica Last India Isles India, North Brunswick, New (America, North) Cape Breton Island (America, North) New South Wales (Australia, Eastern) Society Islands (Pacific Ocean, South)	C. B. P. G. P. G. D. M. W. M. P. G. W. M. Y. G. W. M. L. M. W. M. B. M. W. M.	32 30 s. 45 55 n. 45 30 n. 18 5 n. 46 10 n. 45 2 n. 45 29 30 s. 33 50 s. 45 18 n. 18 22 n. 44 25 n. 59 15 n. 43 0 n. 18 6 n. 18 6 n. 17 56 n. 0 0 0 - 21 15 n. 45 50 n. 46 9 n. 34 0 s.	66 77 1 72 4 72 17 18 5 67 1 77 4 88 23 79 2 76 4 87 6 100 73 1 64 4 60 151 3	00 E. 55 W. 66 E. 60 W. 65 W. 66 W. 65 W. 66 W. 65 W. 66 W. 67 W.	VIII. XV. XVIII. XIV. XIV. XIV. XIV. XVIII. XVIII. II. II. II. II. II. II. II. II. II
Springfield and Kingston Springfield Stamford & Whitby Stambridge Stantstead Steinkoff. Stellenbosch Stephens, St. Stewart's Town Stockbridge Inds. Stockbri	Anstralia, South . Branswick, New (America, North) . Ditto St. John's, Jamaica Toronto District (Canada, Upper) Montreal District (Canada, Lower) Montreal District (Canada, Lower) Namaqualand (Africa, Southern) Stellenbosch (Africa, Southern) Brunswick, New (America, North) Trelawney, Jamaica N. W. Territory (United States) Sweden Toronto District (Canada, Upper) Jamaica Ireland France St. Catherine, Jamaica East India Isles India, North Brunswick, New (America, North) Cape Breton Island (America, North) New South Wales (Australia, Eastern)	G. R. P. G. D. M. W. M. P. G. W. M. P. G. W. M.	32 30 s. 45 55 n. 45 30 n. 18 5 n. 45 10 n. 45 2 n. 29 30 s. 33 50 s. 45 18 n. 18 22 n. 44 25 n. 59 15 n. 18 6 n. 18 6 n. 17 56 n. 0 0 - 21 15 n. 45 50 n. 45 50 n. 46 9 n. 34 0 s.	66 77 1 72 4 72 17 18 5 67 1 77 4 88 23 79 2 76 4 7 4 8 6 100 73 1 64 4 60	00 E	VIII. XY. XY. XYIII. XIV. XIV. XIV. XIV. XIV. XVIII. XIV. XVIII. III.

Station.	Country.	Society.	Latitude.	Longitude.	No. of
		-	0 '	0 ,	
m	Madagascar Is. (Africa, S. E. Coast) .	To My	18 45 s.	46 0 E.	XI.
Tannanarivo	Des Contate Dist (Canada Unpar)	W. M.	44 0 N.		XIV.
Tanti, Island of	Bay of Quinte Dist. (Canada, Upper) .	W. M.	52 36 N.	77 0 w. 9 22 w.	III.
Tarbert	Ireland	A. B.	14 15 N.	98 UE.	IV.
Tavoy	Burman Empire	A. M.	22 0 N.	159 40 w.	×
Tauai Island	Sandwich Islands (Pacific Ocean, North)			176 10 E.	ix.
Tauranga	New Zealand	C. M.		75 42 K.	VI.
Tellicherry	India, South	C. M.	11 45 N.		
Tepouna	Enheino Muwe Island (New Zealand) .	C. M.	35 12 s.	173 55 E. 127 32 E.	IX.
Ternate Island	East India Islands	N. M.	0 50 N.		IV.
Thaba Kurabeli .	Koranas (Africa, Southern)	W. M.	28 15 s.	27 0 E.	X11.
Thaba Unchu	Koranas (Africa, Southern)	W. M.	28 30 s.	26 40 E.	XII.
Thames	Koranas (Africa, Southern)	W.M.	42 40 N.	81 30 w.	XIV.
Thomas	Albany (Africa, Southern)	L. M.	33 35 8.	26 28 E.	XII.
Theopolis	Michigan Territory (United States).	A. M.	42 30 N.	85 15 w.	XVI.
Thomas	Michigan Territory (Control States).	P. G.	42 45 N.	80 45 w.	XIV.
Thomas, St	London District (Canada, Upper)	W. M.		102	
			18 0 N.	76 15 w.	XVIII
Thomas in the East,	Jamaica	P. G.	10 0 14,	10 10 W.	
P. of St.					100
2 Stations.	AND RESIDENCE OF THE PARTY OF T	william -	10 10	79 10 w.	
Thornhill	Canada, Upper	P. G.	43 40 N.		XIV.
Three Rivers	Prince Edward's Id. (America, North) .	G. C. S.	46 15 N.	62 21 w.	XV.
	Canada, Lower	W. M.		***	XIV.
Three Rivers	Essequibo (Guyana, British)	L. M.	7 5 N.	58 55 w.	XIX.
Tiger Creek	Courgier Islands (Pasific Open Couth)	L. M.	7 5 n. 17 0 s. 7 56 n.	159 0 w.	X.
Tilikaveka	Georgian Islands (Pacific Ocean, South)	A. M.	7 56 N.	80 3 E.	VII.
Tillepally	Ceylon	N. M.	13 0 s.	118 0 E.	T.
Timor Island	East ludia Islands		8 45 N.		VI.
Timevelly	India, South	C. M.	0 40 N.	77 42 E.	1000
		C. K.			
		P. G.		W	N
Tinnarary	Ireland	W. M.	52 32 N.	8 7 w.	III.
Tipperary	Tennessee (United States)	A. M.	35 30 N.	89 47 w.	XVI.
Tipion	West Indies	F. G.	11 15 N.	60 45 w.	XVII.
Tobago Island	West flidles	W. M.			
		U. B.			
and the second	201 1 1 1 100 2 100 1 2	A. M.	33 45 N.	90 30 w.	XVI.
Tokshish	Mississippi (United States)		49 47 N	78 44 w.	XVI.
Tonawanda	New York (I pried States)	Δ. Μ.			X.
Tongataboa	Tonga Islands (Pacific Ocean, South) .	W. M.	20 30 s.	175 0 w.	
Toronto	Canada, Upper	W. M.	43 35 N.	79 15 w.	XIV.
		P. O.			
		G. C. S.			Trains.
Tortola Island	Virgin Islands (West Indies)	P. G.	19 5 N.	64 15 w.	XVII.
rorum ismud	A Tright Tourist (11 con America)	W. M.			
	No. of the Alberta	P. G.	50 3 N.	54 50 w.	XV.
Toulinginet Island.	Newfoundland	L. M.	8 30 N.	77 0 h.	VI.
Travancore	India, South	L. M.	8 22 N.		VI.
Travandrum	India, South	C. K.		77 0 E. 6 20 W.	III.
Tresco	Seilly Islands				
Trevandrum	India, South	L. M.	8 22 N.		VI.
Trichinopoly	India, South	W. M.	10 55 N.	78 40 E.	VJ.
- commodowd - 1		F. G.	-	Tongo Sagar	
Trim	Ireland	W. M.	53 35 N.	6 50 w.	III.
Triucomalee	Ceylon	W. M.	8 32 N.	81 19 E.	VII.
	West Indies	C. K.	10 30 N.	61 15 w.	XVII.
Trinidad Island .	West limits	W. M.		I SEE THE	CALCAL A
		C. M.			
		L. M.	13 10 N.	80 10 E.	vi.
Tripassore	India, South		10 To 10 State 10 State 1		
Tryon	Prince Edward's Island (America, North)	W. M.	46 17 N.		XV.
Tsantsaban	Griconas (Africa Southern)	L. M.	28 52 s.		XII.
Tshew	Gridnas (Africa, Southern)	W. M.	29 10 s.	23 5 E.	XII.
Tubuai	Georgian Islands (Pacific Ocean, South)	L. M.	23 30 s.	149 30 w.	X.
Tulbagh	Worcester, (Africa, Southern)	L. M.	33 10 s.	19 10 E.	XII.
Talling.	France	E. M.	45 15 N.	5 37 E.	H.
Tullins	Tunis (Africa, North)	J. S.	36 30 N.	10 45 E.	XI.
Tunis.	Debama Islande (West Indias)	W. M.	21 30 N.	71 5 w.	XVII
Turk's Island	Bahama Islands (West Indies)	B. M.	00 10	1. 0 0.	100000
	m 1	B. M.	21 30 m.	71 5 w.	XVII
Turk's Is. Grand Cay	Bahama Islands (West Indies)	B. M.		71 5 w. 174 30 w. 76 45 w.	XVII
Tutuila	Navigator's Islands (Pacine Ocean, South)	L. M.	11 5 s.	1/4 30 W.	
	New York (United States)	Δ. Μ.	42 30 N.	76 45 W.	KVI.
Tuscarora				No. of the last	1
Tuscarora					
		W. M.	31 10 s.	24 20 E.	XII.
V.	Granff Revnet (Africa Southern)		19 30 s.	174 30 w.	X.
Van Wycks Hoek .	Granff Reynet (Africa, Southern)	W M-		79 0 E.	VI.
Van Wycks Hoek . Vavou Island	Tonga Islands (Pacine Ocean, South) .	W. M.	13 0 N		
Van Wycks Hoek . Vavou Island Vellore	India, South	L. M.	13 0 N.	90 on a	10 T
Van Wycks Hoek . Vavou Island	Tonga Islands (Pacine Ocean, South) .	L. M. F. G.	13 0 N. 13 6 N.	80 20 E.	VI.
Van Wycks Hoek . Vavou Island Vellore	India, South	L. M. P. G. C. K.	13 6 N.	80 20 E.	1
Van Wycks Hoek . Vavou Islaud . Vellore Vepery (Madras) .	India, South	L. M. P. G. C. K. E. M.	13 6 N. 48 47 N.	80 20 E. 2 10 E.	п.
Van Wycks Hoek . Vavou Island . Vellore . Vepery (Madras) .	Tonga Islands (Pacine Ocean, South) India, South India, India, South India, Indi	L. M. P. G. C. K.	13 6 N.	80 20 E.	1
Van Wycks Hoek . Vavou Islaud . Vellore Vepery (Madras) .	Tonga Islands (Pacine Ocean, South) India, South India, South France	L. M. P. G. C. K. E. M.	13 6 N. 48 47 N. 19 0 N.	90 20 E. 2 10 E. 65 0 w.	п.
Van Wycks Hoek Vavou Island Vellore Vepery (Madras) Versailles Virgin Islands	Tonga Islands (Paeine Ocean, South) India, South India, South France West Indies India, South	L. M. P. G. C. K. E. M. U. H.	13 6 n. 48 47 n. 19 0 n.	90 20 E. 2 10 E. 65 0 w.	п.
Van Wycks Hoek . Vavou Island . Vellore . Vepery (Madras) .	Tonga Islands (Pacine Ocean, South) India, South India, India, South India, Indi	L. M. P. G. C. K. E. M. U. H. P. G.	13 6 N. 48 47 N.	9 10 E. 65 0 w.	II. XVII

16

					-
Station.	Country.	Society.	Latitude.	Longitude.	No of Map.
U.			0 /	0 1	
Uawa	New Zealand	C. M.	38 30 s.	178 10 E. 25 20 E.	IX.
Uitenage Town	Untenage (Africa, Southern)	L. M.	33 45 s.	25 20 E.	XII.
Umkve	Amakosa (Africa, Southern)	C. H. W. M.	33 15 s.	27 40 E.	XII.
and Pato Tribes.			29 54 s.	28 58 E.	XII.
Umpokanie Union	Caffraria (Africa, Southern)	W. M. A. M.	36 15 N.	95 17 w.	XVI.
		W. M.	10 0 s.	174 30 w.	x.
Upola Island Upper Dist, (Brunswick Chapel.)	Navigator's Islds. (Pacific Ocean, South) Berbice (Guyana, British)	L. M.	6 40 n.	57 45 w.	XIX.
WagenmakerValley	The Cape (Africa, Southern)	F. P. M.	33 10 s.	18 30 E.	XII.
Waiapu	New Zealand.	C. M.	37 30 s.	178 25 E.	IX.
Waiatui	Sandwich Islands (Pacific Ocean, North Sandwich Islands (Pacific Ocean, North	A. M.	21 40 N. 20 10 N.	158 0 w. 157 0 w.	X.
Wailuka	Sandwich Islands (Pacific Ocean, North	A.M. W.M.	35 40 s.	173 50 E.	IX.
Waima	New Zealand		18 0 N.	155 0 w.	x.
Waimea (Owhyhee		C. M.	35 16 s.	173 45 E. 175 0 E. 67 10 W.	IX.
Waimate Waingaroa	New Zealand	W. M.	37 25 s.	175 0 E.	IX.
Wakefield	Brunswick, New (America, North) .	W. M.	47 30 N.	67 10 w.	XV.
and Woodstock.	and the second s		18 23 N.	77 52 w.	XVIII.
Waldensia Wallage	Nova Scotia (America, North)	H, M. W, M,	18 23 N. 45 50 N.	63 30 w.	XVIII,
and River John.		Tr. M.	13 0 N.	79 30 E.	vr.
Walinjapettan .		F. P. M		79 30 E. 19 30 E.	XII.
Wapperthal	. Clan William (Africa, Southern)	3.8.	52 30 N.	20 30 E.	II.
Warsaw	Poland Western District (Canada, Upper)	W. M.	42 55 N.	82 10 w.	XIV.
Warwick.	Bay of Quinte Dist. (Canada, Upper)	W. M.	44 0 N.	77 0 w.	MIV.
Tonti	Georgian Islands (Pacific Ocean, South) L. M.	17 32 s.	149 43 w.	x.
heite.)	. Sierra Leone (Africa, West Coast) .	. W. M.	8 27 N.	13 10 w.	XI.
Wellington	Dillia Deput (Illian)	C, M.	00 00	149 30 E.	ator -
Wellington Valley Wesleyville and	New South Wales (Australia, Eastern) Amakosa (Africa, Southern)	C. M.	32 30 s. 33 5 s.	27 20 E.	XII.
Mt. Coke. Wesleyville	. Canada, Lower	W. M.	45 15 N. 6 35 N.	72 0 w. 58 0 w	XIV.
West Coast (Eb	Berbice (Guyana, British)	Les Mit	0 00 11,	00 0 "	20.000
nezer Chapel.) West Coast (Han	WE 10 4 W	. L. M.	6 15 N.	57 25 w.	XIX.
ver Chapel.)	st o diama	W. M.	48 2 N.	53 12 w.	xv.
Western Bay	Newfoundland Brunswick, New (America, North)	. W. M.	46 1 N.	63 55 w.	
Westmoreland . Westmoreland, P.	of Jamaica	P. G.	18 10 N.	78 30 w.	
Westmoretand, 1.	Nova Scotia (America, North)	P. G.	44 33 N.		XV.
Wheelock	Askanana Torritory (United States)	. A. M.	33 45 N.	94 30 w.	
Wilks' Harbour	Georgian Islands (Pacific Ocean, South	1) L. M.	17 32 s.	149 44 w.	X.
(Otaheite.)			45 57 N.	72 55 w.	XIV.
William Henry.	. Montreal District (Canada, Lower) .	. P. G.	18 30 N.	77 38 w.	
Williamsfield .	. St. Ann, Jamaica	. A. M.	34 25 N.		
Willstown	. Alabama (United States)	P G.	44 57 N.	65 24 W.	
Wilmot	Nova Scotia (America, North) Nova Scotia (America, North)	. W. M.	45 1 N.	64 1 w.	xv.
TURINGE	2	P. G.	00 00	151 0 в.	viii.
Windsor	. New South Wales (Australia, Eastern)	, W. M.	33 30 s. 49 10 N	151 0 E. 9 15 E.	VIII.
Winnenden	Wirtemberg (Kingdom of)	. W. M.	49 10 N 42 43 N.	80 20 W	
Woodhouse	. London District (Canada, Upper) .	P. G.	47 30 N.	67 10 w	xv.
Woodstock	. Brunswick, New (America, North) .	C. K.	33 57 s.	18 23 E.	XII.
Wynberg	. The Cape (Africa, Southern)	W. M.			
Yaknokchaya	Mississippi (United States)	. A. M.	32 15 N	. 89 30 w	. XVI.
(Choctaws, Tri	be		1	1 3 3 1	1
013.	The second of th	-	17 50 N	. 76 23 w	XVIII.
Yallahs	St. David's, Jamaica	. B. M. W. M.			
Yarmouth	. Nova Scotia (America, North)	P. G.			1
	12	G. C.	8.	00	
Yellow Lake .	North-West Territory (United States)	. A. M.	40 0 N	. 92 0 w	XVI.
Yonge	North-West Territory (United States) Johnstown (Canada, Upper)	. P. G.	44 27 N	. 75 55 w	XIV.
Tooler		Mr. De			7 - 7
		w. M		. 79 10 w	xiv.
Yonge Street .	. Toronto District (Canada, Upper) .	. W. M		13 12 W	
York	. Sierra Leone (Africa, West Coast) .	. W. M	51 57 N	. 7 55 W	
Youghall	sl. Bahama Islands (West Indies)	B. M.	51 57 N 23 15 N	. 75 0 W	
Yuma, or Long	st. Danama Islanda (" est Indes)				1
Zante, Island of	. Ionian Isles	. W. M	. 38 0 N	. 20 30 ≥	. II.
Zante, Island Of		-			

ADDENDA.

Station.	Country,	Society.	Latitude.	Longitude.	No. of Map.
		-	9 /	0 ,	
Abbetsford	Montreal District (Canada, Lower) .	P. G.	45 30 N.		
Akropong		P. G.	6 20 N.	73 0 w. 2 30 w.	XIV.
Alibag	India. South	A. M	0 20 N.	2 30 W.	X1. V1.
Ambovna Island .	Sea of Banda (East India Isles)	N. M.	2 0 s.	129 30 E.	IV.
Amherst	Burman Empire	A. B.	16 0 N.	98 0 E.	IV.
Amherst	New Brunswick	P. G.	45 50 N.	63 50 w.	xv.
Argos	Greece	A. M.	39 0 N.	22 40 E.	II.
Banda Islands	Sea of Banda (East India Isles)	N. M.	5 0 s.	129 0 E.	IV.
Banjarmassin	Borneo (East India Isles)	R. M.	2 30 s.	106 0 E.	IV.
Beersheba	Africa, South	P. M.	29 55 s.	27 55 E.	XII.
Beka	Africa, South.	W. M.	28 15 s.	30 50 E.	XII.
Berhampore	India, South	B. G.	19 30 N.	84 20 E.	VI.
Bethany Bethel	Africa, South	B. M. S. B. M. S.	29 10 s, 32 30 s.	25 80 E. 26 25 E.	XII,
Bethuile	Africa, South	P. M.	30 30 s.	26 25 E. 26 30 E.	XII.
Bok Tuklo	Louisiana (United States).	A. M.	32 30 N.	92 10 w.	XII.
Brisbane	Moreton Bay, Australia	C. M.	27 10 N.	152 0 E.	VIII.
Buenos Ayres	America, South	A. M. E.	34 30 s.	58 0 w.	XIX.
Caldwell	Guinea, Africa	A. B.	7 0 N.	11 0 w.	XI.
Candia	Mediterranean	選.	7 0 N. 35 0 N.	25 0 E.	II.
Cape Town	Guinea, Africa	28.	5 0 N.	7 0 w.	XI.
Carolina, North .	United States	A. B.	35 45 N.	80 40 w.	XVI.
Clarendon	Ottawa District, Canada	W. M.	46 0 N.	77 0 w.	ZIA"
Coepang	Timor (East India Islands)	N. M.	10 0 s.	124 0 E.	VIII.
Darwhar	India, South	0. M.	15 30 N.	75 0 E.	VI.
Dehneh	Guinea, Africa	H.	7 0 N.	7 10 w.	XI.
Dindigal	India, South	A. M. P. G.	10 30 N.	78 10 E.	VI.
Eagle Town	Mississippi (United States)	A. M.	32 0 N.	91 30 w.	XVL
Ebenezer	A felos Conth	R. M.	31 50 s.	18 30 E.	XVI.
Edina	Guinea, Africa	A. B.	6 0 N.	9 0 w.	XI.
Fair Hope	Guinea, Africa	A. N.	5 30 N.	8 0 w.	XI.
Font du Lac.	America, North	A. N.	47 0 N.	92 0 w.	XVI.
Gaspé	Canada, Lower	P. G.	46 45 N.		
Ginani	Africa, South.	A. M.	28 45 s.	71 ·0 w. 31 ·15 E.	XIV.
Good Water	Louisiana (United States)	A. M.	32 15 N.		XVI.
Greenville	North Carolina (United States)	A. M.	35 15 N.	22 22 MAR	XVI.
Hlangeroa	Africa, South	А. м.	28 10 s.	31 20 E,	XII.
Indian Village	Arkansas Territory (United States)	A. B.	36 20 N.	96 0 w	XVI.
Ditto	Ditto	A. M. E.	35 0 N.		XVI
Ditto	Ditto	A. M. E	33 20 N.		XVI.
Ditto	Ditto Canada, Upper	A. B.	46 45 N.		XVI.
Ditto	Michigan Territory (United States)	A. M. E.	43 45 N.		XVI.
Ditto	Ditto	A. B.	44 30 N.		XVI.
444	Missouri Territory (United States) Ditto	A. B.	41 30 N		XVI.
		A. B.	40 30 N. 40 0 N.		KVI.
	Ditto	A. B.	41 30 N.		XVI.
Ditto	Ditto		39 15 N.	99 0 w	CVI.
Ditto	Ditto	A. B.	38 45 N.	97 30 w.	XVI.
Ditto	Ditto	A. B.	37 40 N.	97 30 w.	XVI.
	Ditto	A. M. E.	36 45 N.	90 30 w.	XVI.
Dirto	Tennessee (United States)	A. M.	35 30 N.		XVI.
					KIII.
Kingston	New Brunswick	P. G.			KV.
- 1 1	the state of the s	1			

Station.	Country.	Society.	Latitude.	Longitude.	No. o Map.
			0 /	0 ,	
Larnica	. Island of Cyprus (Mediterranean)	A. M.	35 0 N.	33 50 E.	II.
Letty Island .	Timor Islands (East India Isles)	N. M.	8 30 s.	127 40 E.	VIII.
L. qui Parle	America, North	Δ. M.	44 50 N.	95 30 w.	XVI.
Sioux Indians			33 30 30		2,120
Mal Bay	Gaspé District (Lower Canada)	P. G.	48 30 N.	64 30 w.	xv.
Moa Island .	Timor Islands (East India Isles)	N.M.	8 30 s.	128 15 E.	VIII.
Mokotling .	Africa, South	P. M.	29 15 s.	28 30 E.	XII.
Monado	Celebes Island (East India Isles)	N. M.	1 30 M.	124 0 K.	IV.
Morija	Africa, South	P. M.	30 0 s,	29 10 E.	XII.
Nellore	District of Jaffna (Ceylon Island)	C. M.	9 18 N.	80 40 E.	VII.
New Fairfield	. Canada, Upper	V. B.	42 40 N.	81 30 w.	XIV.
Nez Perces	Canada, Upper America, North	A. M.	46 40 N.	114 0 w.	ZIII.
Osage Village	. Arkansas Territory (America, North) .	A. M. E.	37 0 N.	98 30 w.	XVI.
Ottawa	Ottawa District (Canada)	W. M.	45 40 N.	75 30 w,	XIA.
Patras	Greece	A. B.	38 0 N.	23 30 E.	11.
Petiteodiae,	New Brunswick	W. M.	46 5 N.	64 50 w.	xv.
with Buctouel		17 2 341	30 0 4.	02 00 111	26.74
ine Ridge	Louisiana (United States)	A. N.	31 45 N.	93 0 w.	XVI.
Pokeguma	America, North	A. M.	44 30 N.	93 30 w.	XVI.
Sionx Indians	v + v - v				-
Pondicherry	. India, South	A. B.	12 0 N.	79 45 E.	VI.
Pontianak .	. Borneo (East India Isles)	N. M.	0 10 N.	110 20 E.	IV.
Ramnad	. India, South	r. o.	8 10 N.	77 30 E. 100 0 w.	WIL.
Red River	. America, North	C. M.	44 0 N.	100 0 w.	XVI.
lio Janeiro	. America, South	A. N. E.	23 0 s.	44 40 w.	XIX.
Roma Island .	. Timor Islands (East India Islands)	N. M.	7 30 s.	127 30 E.	VIII.
Rottee Island ,	. Timor Islands (East India Islands)	N. M.	11 0 s.	123 0 E.	VIII.
tum Kay	, Bahama Islands (West Indies)	в. м.	23 35 N.	74 45 w.	XVII.
ambas	. Borneo (East India Isles)	A. M.	1 30 N.	109 30 E.	iv.
ambhulpoor .	. India, North	B. F. W.	21 30 N.	84 0 E.	v.
yra Island	. Grecian Archipelago	C. M.	39 0 N.	24 30 E.	п.
haba Bojsiou .	. Africa, South	P. M.	29 50 s.	30 15 к.	XII.
illepally	District of Jaffna (Ceylon)	A. M.	9 12 N.	80 15 E.	VII.
rebizonde	Asin, Minor	A. M.	40 45 N.	38 40 E.	
		A. M.	20 30 N.	00 40 E.	IV.
mlaria	. Africa, South	A. M.	30 0 s.	30 45 m.	XII.
Vheelock	. Louisiana (United States)	A. M.	31 30 N.	92 0 w.	XVI.
Viagara	. New York (United States)	A. B.	43 10 N.	79 0 w.	XVI.
Vinnchagoes	North West Territory (United States) .	A. M. E.	43 30 N.	89 0 w.	XVI.
Indians.	Acting South	The same state			1000
Vorcester	, Africa, South	B. M.	33 30 s.	21 20 E.	XII.

A SELECTION FROM THE CATALOGUE OF

JAMES WYLD,

GEOGRAPHER TO THE QUEEN,

CHARING CROSS EAST, LONDON,

FOUR DOORS FROM TRAFALGAR SQUARE.

A GENERAL ATLAS.

Containing 58 maps of the various parts of the World, including all the recent Discoveries, columbier folio, full coloured, and half-bound russia, 10l. 10s.

This is the largest and best ATLAS published.

A GENERAL ATLAS,

Selected from the preceding, containing 30 maps, full coloured, and half-bound calf, 6l. 6s.

AN ATLAS OF THE WORLD,

Comprehending separate maps of its various countries, constructed and drawn from the latest astronomical and geographical observations, imperial 4to., coloured, and half-bound, 2l. 12s. 6d.

This Atlas does not consist of copies of existing works, differing only in appearance, but is the result of careful investigation and minute research; the whole being compiled from the most authentic and valuable materials, and every effort made to insure accuracy and perspicuity. The maps are illustrated by copious Tables of the Extent, Population, &c., of the several countries; comprising a Summary of Geographical and Statistical Information, in a more condensed form than has hitherto been effected.

WYLD'S SCHOOL ATLAS, with a copious Index, 12s. ATLAS CLASSICA, 12s.

WORLD ON MERCATOR'S PROJECTION.

Very beautifully engraved, and neatly coloured. This map has been compiled with great care, and it contains every discovery to this time. On a large sheet, 10s. 6d.; in a case, 16s.; handsomely mounted on rollers, varnished, 1l. 1s.

EUROPE.

EUROPE, six sheets, divided into its Empires, Kingdoms, and States, describing the Great Roads and Physical Features, in sheets, 1l. 12s. Size, 5 feet 3 inches by 5 feet 6 inches. On rollers, and handsomely coloured, 2l. 12s. 6d.

EUROPE, describing its Political Divisions and Great Roads. One sheet, 5s.; on roller, 10s.

EUROPE, the CENTRAL STATES of, including parts of France, Russia, Italy, &c., describing the Post Roads. Four sheets. 5 feet wide, by 4 feet 5 inches high, 1l.; in case, 1l. 10s.

FRANCE, showing the Post Roads and Departmental Divisions. Four sheets, 4 feet 2 inches, by 4 feet 2 inches, 16s.; in case, 1l. 6s.

FRANCE, divided into Departments. One sheet, 5s.; in case, 8s. 6d.

GERMANIC CONFEDERATED STATES, including the Kingdom of Prussia, 7s. 6d.; in case, 12s.

GREECE, and the IONIAN ISLANDS, a new Map, constructed chiefly from original materials, in which it has been attempted to improve the Ancient and Modern Geography of that Country, showing the New Boundary of. One large sheet, 12s.; in case, 16s.

In addition to much original information, the author has availed himself of the very valuable Surveys and Astronomical Observations of Captain W. Smyth, R. N., the Trigonometrical Surveys of Chabert, Beauchamp, and Gauttier, and the Itineraries and Travels of Gell, Col. Leake, Pouqueville, Dodwell, &c.

ITALY, including the Southern part of Germany and the Kingdom of Illyria, distinguishing their Natural Features and Political Divisions; also the Post Roads and Stations, with the number of Posts between each Station; and Explanatory Notes relative to Distances, Passes, &c., &c. Four sheets, 4 feet 1 inch wide, by 4 feet 6 inches high, 11; in case, 11. 10s. ITALY, reduced from the larger Map. One sheet, 7s. 6d.; in case, 12s.

MEDITERRANEAN. One large sheet, 5s.

RHINE, (new Map, showing the Course of the,) from its Source to the Lake Constance, with the surrounding Country. Two sheets. In a case, 8s.

RUSSIAN DOMINIONS in EUROPE, the Post Roads and new Govern-

ments, from the Russian Atlas, 16s.; in case, 1l. 6s. 6d.

SPAIN and PORTUGAL, Military Map of, compiled from the Surveys of Lopez, Tofino, and Original Documents communicated by British, French, and other Officers, collected during the various Campaigns in those Countries; adjusted by Astronomical Observations, describing the Post Roads, Stations, Distances, Chains of Mountains, and Military Passes. Four sheets. 6 feet 6 inches, by 4 feet 4 inches, 2l.; in case, 3l. 6s.

This Map forms an excellent accompaniment to the various Histories of the Peninsular War, as it particularly describes the places and dates of the different battles.

SPAIN and PORTUGAL, reduced from the large Map. One sheet, 5s.; in case, 10s.

SWEDEN and NORWAY. One sheet, 6s. 6d.; in case, 12s.

SWITZERLAND, drawn from the Surveys of Weiss, Keller, and others, upon which the great and lesser Carriage Roads, Footpaths, Chains of Mountains, Glaciers, Lakes, &c., are distinctly represented; with Tables of the Population of the Cantons, and Altitudes of the principal Mountains and Lakes. One sheet, 7s.; in case, 12s.

UNITED STATES

Of North America, including the British Possessions—the Canadas, Nova Scotia, and New Brunswick, with the Roads, Railways, and Canals most accurately laid down. Price, in sheets, 1l. 11s. 6d.; in a case, 2l. 2s.; on rollers, varnished, 2l. 12s. 6d.

"The extensive sale of this map, both in Europe and America, and the great praise that has been bestowed upon it, warrants the publisher in affirming it to be the best map of this country that is published."

NORTH AMERICA,

New Map of, exhibiting the recent Discoveries, describing the Boundary Lines between the Territories of Great Britain, the United States, and the Mexican and Central States. Seven sheets. 6 feet 1 inch high, by 5 feet 10 inches wide, 1l. 16s. Mounted on rollers and handsomely coloured, 2l. 12s. 6d.

NEW BRUNSWICK and NOVA SCOTIA, Map of the Provinces of, describing the New Settlements, Townships, &c., with the Tracts of Land granted to the various Companies, &c., including also the Islands of Cape

Breton and Prince Edward. Two sheets. 3 feet 5 inches wide, by 2 feet

5 inches high, 14s.; in case, 1l.

UPPER CANADA, Map of the located Districts in the Province of, describing all the New Settlements, Townships, &c., with the adjacent Frontiers; compiled from the latest Surveys in the Surveyor-General's Office; with Plans of York Harbour, Kingston Harbour, and Sackett's Harbour. Two sheets. 3 feet high, by 4 feet 3 inches wide, 16s.; in case, 1l. 6s.

UPPER CANADA, Map of the Province of, describing all the New Settlements, Townships, &c., with the adjacent Countries from Quebec to Lake Huron. New edition. One sheet. 2 feet 1 inch, by 3 feet 2 inches, 10s.;

in case, 12s.

LOWER CANADA, Province of, showing the Townships, &c. New edition, 10s.; in case, 12s.

SOUTH AMERICA,

New Map of, drawn chiefly from original manuscript Maps, with extensive additions, showing the New States. Eight sheets. 8 feet 2 inches high, by 5 feet 10 inches wide, 3l. 12s. Mounted on rollers and handsomely coloured, 5l. 12s. 0d.

SOUTH AMERICA, on rollers, varnished, 11. 12s.

ENGLAND AND WALES,

Projected from the Trigonometrical Operations made for the General Survey of the Kingdom; exhibiting the Cities, Borough and Market Towns, Parishes, Villages, Mail and Turnpike Roads, Rivers, Canals, Railways, and Gentlemen's Seats, including Useful Tables of the Altitudes of the Mountains, &c. On a scale of 10 miles to an inch. Two sheets. 3 feet 4 inches wide, by 4 feet 3 inches high, 18s. In pocket case, 1l. 8s. 6d.; on roller, varnished, 1l. 18s. 6d. A smaller Map, in case, 9s.; on roller, varnished, 15s.

RAILWAY MAP OF ENGLAND, in case, 6s. Smaller ditto, 2s. 6d. MAP OF LONDON and the COUNTRY ROUND LONDON.

WYLD'S RAILROAD GUIDES-

London and Birmingham Railroad Guide, with a Map of the Line, 2s. London, Liverpool, Manchester, and Birmingham Guide, with a Map, 3s. Southampton Railway Guide, 2s.

Great Western Railway Guide, 3s.

WYLD'S ROAD DIRECTOR, in case, 6s.

WYLD'S GEOLOGICAL MAP OF THE BRITISH ISLES, one sheet, 5s. On rollers, varnished, 10s.

SCOTLAND, two sheets, to fold in a pocket case, 11. 6s. 6d. Smaller Map, one sheet, 10s.

IRELAND, two sheets, to fold in a pocket case, 1l. 3s. 6d. Smaller Map, one sheet, 9s.

AUSTRALIA,

Showing the New Settlements, with the recent Discoveries in the Interior of New South Wales and Van Dieman's Land. One sheet, 6s.; in case, 10s. NEW SOUTH WALES AND SOUTHERN AUSTRALIA, one sheet. 6s.; in case, 10s.

AFRICA.

New General Map of, compiled from authentic Accounts of Travels, both Ancient and Modern. Six sheets. 5 feet 3 inches wide, by 5 feet 6 inches high, 11. 12s.

MAP OF INDIA, constructed with great care and research from all the latest authorities, and intended more particularly to facilitate a reference to the Civil and Military Stations, with a Polometrical Table of reciprocal distances, one large sheet, 15s.; in case, 1l.

AN INDEX TO WYLD'S MAP OF INDIA, containing the names of many thousand places, with their latitude and longitude, Syo., 10s.

MAP OF THE COUNTRIES BETWEEN TURKEY AND BURMAH, extending from the Black Sea to the Burman Empire, and comprising the Ottoman Dominions, Persia, Bokhara, and India, with the Black, Red, and Caspian Seas, four small sheets, 1l.; in case, 1l. 10s.

ASIA, four sheets, mounted on rollers, and handsomely coloured, 2l. 12s. 6d.

AFRICA, six sheets, ditto, 2l. 12s. 6d.

A MAP OF THE WORLD,

Illustrating the operations of the British and Foreign Bible Society, and showing the Position of the Dialects and Languages of the Countries into which the Bible has been translated, with numerous Statistical Tables, two large sheets, 10s. 6d.; in a case, 1l. 1s.; on a roller, varnished, 1l. 14s.

A MISSIONARY ATLAS OF THE WORLD,

Showing the Stations of the Protestant Missionary Societies. The maps are coloured into the prevailing Religion of each Quarter of the Globe, with an Index of Latitudes and Longitudes, in handsome cloth binding, 14s. "This work is published under the sanction of the Protestant Missionary Societies."

WYLD'S TWELVE-INCH GLOBES,

Containing all the Modern Discoveries, and the Stars calculated on the Celestial Globe to the year 1840, on mahogany stand, 3l. 18s. 6d.

DITTO, on mahogany stand, chair high, 61. 6s.

WYLD'S TREATISE ON THE USE OF THE GLOBES, and the Construction of Maps, 3s.

THE YOUNG ASTRONOMER, a series of familiar Lectures on Astronomy, 4s.

TERRESTRIAL AND CELESTIAL GLOBES, three inches in diameter, on stand and frame, 16s.

Catalogues may be had upon application to JAMES WYLD, Charing Cross East.

MAPS, CHARTS, PLANS OF ESTATES, &c.

Accurately drawn, copied, reduced, or enlarged, and engraved or lithographed in the best manner.

MAPS, mounted on linen, with rollers, either common or with springs, and fitted up in mahogany cases, suitable for Public Offices, Librar es, &c.; likewise to fold in cases for the pocket, or in leather cases, to imitate books in various bindings.

MAPS, CHARTS, GLOBES, ATLASES, AND GUIDE BOOKS OF EVERY DESCRIPTION, BRITISH AND FOREIGN.

The Ordnance Survey of Great Britain, and every publication connected with Geographical Science.

